BEFORE THE BOARD OF SUPERVISORS OF THE COUNTY OF FRESNO STATE OF CALIFORNIA

RESOLUTION ADOPTING AND LEVYING THE SPECIAL TAX FOR DEVELOPED PROPERTIES
WITHIN COMMUNITY FACILITIES DISTRICT NO. 2006-01 (POLICE PROTECTION SERVICES)
COUNTY OF FRESNO, INCLUDING ITS ANNEXATION TERRITORIES, FOR FISCAL YEAR 2020-21

WHEREAS, the Countywide Community Facilities District ("CFD") is comprised of the original CFD 2006-01 and its associated annexation territories nos. 1A, 2A, 1B, 3A, 7A, 8A, 8B, 9A, and 10A (collectively, the "District")¹;

WHEREAS, under County Ordinance No. 06-010 for the original Community Facilities District No. 2006-01, County Ordinance No. 06-014 for Annexation Territory No. 1A, County Ordinance No. 06-021 for Annexation Territory 2A, County Ordinance No. 07-046 for Annexation Territory No. 1B, County Ordinance No. 08-031 for Annexation Territory No. 3A, County Ordinance No.12-014 for Annexation Territory No. 7A, County Ordinance No. 15-002 for Annexation Territory No. 8A, County Ordinance No. 15-004 for Annexation Territory No. 8B, County Ordinance No. 17-015 for Annexation Territory No. 9A, and County Ordinance No. 19-014 for Annexation Territory No. 10A, the Board of Supervisors (this "Board") of the County of Fresno, or its designee, is authorized by ordinance, resolution or by other action if permitted by applicable law to establish the specific amounts of the Special Tax to levy on each Developed Property, referred to below, within the District for each County fiscal year;

WHEREAS, as provided in the Special Tax Rate and Method of Apportionment of the District, which is Exhibit B of each of the forgoing County Ordinances, the CFD Administrator annually shall calculate the rates of the Special Tax based on the Special Tax Rate and Method of Apportionment of the District;

¹ Each annexation territory is designated as "Annexation Territory No. [specify number, e.g., 1A, 2A, 1B, 3A,7A, 8A, 8B, 9A, or 10A respectively] of Community Facilities District No. 2006-01 (Police Protection Services) of the County of Fresno. For the ease of reference in this resolution, such annexation territories are referred to by their respective annexation territory numbers only (e.g., 1A, 2A, 1B, 3A, 7A, 8A, 8B, 9A, or 10A respectively).

WHEREAS, the CFD Administrator duly calculated the specific maximum rates of the Special Tax, as set forth in Exhibit A to this resolution, pursuant to the Special Tax Rate and Method of Apportionment of the District, with respect to the District for County Fiscal Year 2020-21;

WHEREAS, that calculation by the CFD Administrator of the specific maximum rate of the Special Tax is shown in Exhibit D to this resolution and was based, in part, on the Annual Escalation Factor, as defined in the Special Tax Rate and Method of Apportionment of the District;

WHEREAS, the CFD Administrator, in calculating the specific maximum of the Special Tax, determined that the Escalation Factor Adjustment as defined in the Special Tax Rate and Method of Apportionment of the District, must be analyzed for the District for the County FY 2020-2021, as shown in Exhibit E;

WHEREAS, the CFD Administrator determined that since the cumulative increase of actual costs is greater than the cumulative annual escalation factor the Escalation Factor Adjustment should be zero percent in respect to the District for County FY 2020-2021, and therefore, the Annual Escalation Factor should not affected by that Escalation Factor Adjustment for the District for County FY 2020-21;

WHEREAS, the rates and amounts calculated by the CFD Administrator do not exceed any rates or amounts allowed pursuant to the Special Tax Rate and Method of Apportionment of the District;

WHEREAS, the Annual Escalation Factor is not a new tax, but an inflationary adjustment established in the Special Tax Rate and Method of Apportionment of the District, which was approved by the qualified electors (i.e., qualified landowner voters) of the District, and therefore the County is not legally required under California Constitution, Articles XIII C or XIII D, which are included in "Proposition 218," or under any other law, to obtain the approval from any of the qualified electors of the District with respect to any of the matters that are the subject of this resolution;

WHEREAS, the CFD Administrator duly determined that, as of June 1, 2020, 398 Taxable Properties within the District were Developed Residential Properties, 397 of which contained one Unit each and one of which contained two Units, for a total of 399 Residential Property Units;

WHEREAS, accordingly, the CFD Administrator prepared a certified list of all parcels in the District that are subject to the Special Tax levy ("CFD Administrator's Certified List") as follows: (a) the CFD Administrator identified those 398 Developed Residential Properties within the District for County Fiscal Year 2020-21, pursuant to the Special Tax Rate and Method of Apportionment of the District; and (b) the specific amount(s) of the Special Tax, which are at the maximum rate(s), respectively, of the Special Tax, all of which is set forth in Exhibit B to this resolution;

WHEREAS, a boundary map of the District is shown in Exhibit C to this resolution;

WHEREAS, those 398 Developed Residential Properties within the District for County Fiscal Year 2020-21 are, under the Special Tax Rate and Method of Apportionment of the District, subject to the levy of the Special Tax of the District for County Fiscal Year 2020-21;

WHEREAS, all capitalized terms used in this resolution are defined in the Special Tax Rate and Method of Apportionment of the District, unless otherwise defined in this resolution;

NOW THEREFORE, BE IT RESOLVED, FOUND, AND DETRMINED:

- 1. All of the recitals above are true and correct.
- 2. The CFD Administrator duly calculated the specific maximum rates of such Special Tax, as set forth in Exhibit A, pursuant to the Special Tax Rate and Method of Apportionment of the District, above, with respect to the District for Fiscal Year 2020-21.
- 3. The rates and amounts calculated by the CFD Administrator do not exceed any rates or amounts allowed under the Special Tax Rate and Method of Apportionment of the District.
- 4. The Annual Escalation Factor is not a new tax, but rather, an inflationary adjustment established in the Special Tax Rate and Method of Apportionment of the District, which was approved by the qualified electors (i.e., qualified landowner voters) of the District, and therefore the County is not legally required under California Constitution, Articles XIII C or XIII D, which are included in "Proposition 218," or under any other law, to obtain the approval from any of the qualified electors of the District with respect to any of the matters that are the subject of this resolution.

- 5. The Board hereby determines, approves, authorizes, establishes, and adopts the maximum rates for the Special Tax, as set forth in Exhibit A, with respect to the District for Fiscal Year 2020-21.
- 6. The CFD Administrator duly determined the Developed Properties and the specific amounts of the Special Tax, as set forth in Exhibit B, under the Special Tax Rate and Method of Apportionment of the District, above, with respect to the District for Fiscal Year 2020-21.
- 7. The specific amounts of the Special Tax to be levied on each Developed Property, shall be levied at the maximum rates of the Special Tax, as set forth in Exhibit A, as applicable for the land use class and description of property (as defined in the Special Tax Rate and Method of Apportionment of the District), within the District for County Fiscal Year 2020-21.
- 8. The Board hereby accepts, approves, and adopts the CFD Administrator's Certified List stating that there are 398 Developed Residential Properties within the District, 397 of which contain one Unit each and one of which contains two Units, for a total of 399 Residential Property Units, as set forth in Exhibit B, for County Fiscal Year 2020-21, and therefore, this Board does hereby levy the Special Tax in the specific amounts, as further set forth in Exhibit B, on all such Developed Properties within the District, as further set forth in Exhibit B, as applicable for land use class and description of property (as defined in the Special Tax Rate and Method of Apportionment of the District), for County Fiscal Year 2020-21.
- 9. The Clerk of the Board promptly shall file this resolution, or a certified copy, with the Auditor-Controller/Treasurer-Tax Collector, but not later than August 10, 2020 (unless the Auditor-Controller/Treasurer-Tax Collector gives prior written consent to receive this resolution, or a certified copy, at a later date, in which case this resolution, or a certified copy, shall be promptly filed with the Auditor-Controller/Treasurer-Tax Collector not later than August 28, 2020).
- 10. The Clerk of the Board, the CFD Administrator, and the Auditor-Controller/Treasurer-Tax Collector are each individually authorized to take all necessary actions to carry out this resolution to the fullest intent provided in this resolution.
 - 11. This resolution is effective immediately upon its adoption by this Board.

1	BE IT FURTHER RESOLVED, that this resolution shall take effect immediately upon its
2	adoption by this Board.
3	
4	
5	
6	
7	
8	
9	THE FOREGOING, was passed and adopted by the following vote of the Board of Supervisors
10	of the County of Fresno this <u>7th</u> day of July, 2020, to wit:
11	
12	AYES: Supervisors Brandau, Magsig, Mendes, Pacheco, Quintero
13	NOES: None
14	ABSENT: None
15	ABSTAINED: None
16	Ernest Buddy Mendes, Chairman of the Board of Supervisors of the County of Fresno
17	
18	ATTEST: Bernice E. Seidel
19	Clerk of the Board of Supervisors County of Fresno, State of California
20	By: Susan Bishop
21	Deputy
22	
23	
24	
25	
26	
27	
28	5

Exhibit A

County Wide CFD No. 2006-01; Annexation 1A, Annexation 2A, Annexation 1B, Annexation 3A, Annexation 7A, Annexation 8A, Annexation 8B, and Annexation 9A

Special Tax for FY 2020-21 Developed Property

Land Use Class 1, Residential	
Property	\$768.53
Land Use Class 2, Multi-Family	
Property	\$578.11

Note: If the proposed special tax includes an odd number of cents, then the amount of the tax collected will be slightly different. This is due to the Auditor-Controller/Treasurer-Tax Collector's statutory process for collection, in which an odd number may not be entered on the tax roll because the amount must be divisible by two (for two payment installments). Pursuant to Revenue and Taxation Code section 2152.5, the odd cent will be dropped to make an even number that will then be the actual amount collected. This will result in the total special tax collected being a few dollars lower than the proposed amount that goes to the Board.

EXHIBIT B

Countywide, CFD No. 2006-01 (Including annexation territories 1A, 1B, 2A, 3A, 7A, 8A, 8B, 9A) Certified List of All Parcels in the District Subject to Special Tax Levy

I, Thomas Trester, Sheriff's Administrative Services Director, am the duly appointed designee of the Sheriff's Office of the County of Fresno, the CFD Administrator for Community Facilities District No. 2006-01 (Police Protection Services) County of Fresno, including any annexation territories (collectively, the "District"), and hereby state and certify, as follows:

- 1. The boundary map of the District that is attached to this certificate is true and complete.
- 2. After carefully and diligently conducting a review of the County of Fresno's records concerning the District, making other inquiries and investigations as I reasonably deem appropriate, and receiving certain information certified from the Department of Public Works and Planning, I have determined that, as of May 10, 2019, the following parcels are Developed Properties of Land Use Class 1, Residential Property, and for that reason are subject to the levy of the Special Tax of the District for County Fiscal Year 2019-20, in the following specific amount(s):

	No. Developed Property Parcel Number	CFD Title	Tract No.	Amount of Special Tax to be levied on each parcel for County <u>Fiscal Year 2019-20</u>
1.	043-250-08S	Caruthers	5401	\$768.53
2.	043-250-09S	Caruthers	5401	\$768.53
3.	043-250-10S	Caruthers	5401	\$768.53
4.	043-250-11S	Caruthers	5401	\$768.53
5.	043-250-12S	Caruthers	5401	\$768.53
6.	043-250-13S	Caruthers	5401	\$768.53
7.	043-250-14S	Caruthers	5401	\$768.53
8.	043-250-16S	Caruthers	5401	\$768.53
9.	043-250-17S	Caruthers	5401	\$768.53
10.	043-250-18S	Caruthers	5401	\$768.53
11.	043-250-19S	Caruthers	5401	\$768.53
12.	043-250-20S	Caruthers	5401	\$768.53
13.	043-250-22S	Caruthers	5401	\$768.53
14.	043-250-23S	Caruthers	5401	\$768.53
15.	043-250-24S	Caruthers	5401	\$768.53
16.	043-250-25S	Caruthers	5401	\$768.53
17.	043-250-26S	Caruthers	5401	\$768.53
18.	043-250-27S	Caruthers	5401	\$768.53
19.	043-250-32S	Caruthers	5401	\$768.53
20.	043-250-33S	Caruthers	5401	\$768.53
21.	043-250-34S	Caruthers	5401	\$768.53
22.	043-250-36S	Caruthers	5401	\$768.53
23.	043-250-37S	Caruthers	5401	\$768.53
24.	043-250-38S	Caruthers	5401	\$768.53
25.	043-250-40S	Caruthers	5401	\$768.53
26.	043-250-41S	Caruthers	5401	\$768.53
27.	043-250-42S	Caruthers	5401	\$768.53
28.	043-250-43S	Caruthers	5401	\$768.53
29.	043-250-45\$	Caruthers	5401	\$768.53
30.	043-250-46S	Caruthers	5401	\$768.53
31.	043-250-47S	Caruthers	5401	\$768.53
32.	043-250-48S	Caruthers	5401	\$768.53
33.	043-250-49S	Caruthers	5401	\$768.53
34.	043-250-50S	Caruthers	5401	\$768.53
35.	043-250-51S	Caruthers	5401	\$768.53
36.	043-250-52S	Caruthers	5401	\$768.53
37.	043-250-53S	Caruthers	5401	\$768.53
38.	043-250-54S	Caruthers	5401	\$768.53
39.	043-250-55S	Caruthers	5401	\$768.53
40.	043-250-56S	Caruthers	5401	\$768.53
41.	043-250-57S	Caruthers	5401	\$768.53
42.	043-250-59S	Caruthers	5401	\$768.53
43.	043-250-60S	Caruthers	5401	\$768.53
44.	043-250-61S	Caruthers	5401	\$768.53
45.	043-250-62S	Caruthers	5401	\$768.53
46.	043-250-63S	Caruthers	5401	\$768.53
47.	043-250-64S	Caruthers	5401	\$768.53
48.	043-250-65S	Caruthers	5401	\$768.53
49.	043-250-66S	Caruthers	5401	\$768.53
50.	053-500-01S	Countryside Estates	5504	\$768.53
51.	053-500-02S	Countryside Estates	5504	\$768.53

5.	2	053-500-03\$	Countryside Estates	5504	\$768.53
52					
53			Countryside Estates	5504	\$768.53
54	4. (053-500-05S	Countryside Estates	5504	\$768.53
5	5. (053-500-06S	Countryside Estates	5504	\$768.53
56	6 (053-500-07S	Countryside Estates	5504	\$768.53
			Countryside Estates	5504	\$768.53
			The second secon	5504	\$768.53
			Countryside Estates		A TANK OF THE PARTY OF THE PARKET OF THE PAR
5	9.	053-500-10S	Countryside Estates	5504	\$768.53
6	0.	053-500-11S	Countryside Estates	5504	\$768.53
			Countryside Estates	5504	\$768.53
			Countryside Estates	5504	\$768.53
			2) 2 3 3 3 3	5504	\$768.53
			Countryside Estates		
6	4.	053-500-15S	Countryside Estates	5504	\$768.53
6	5.	053-500-16S	Countryside Estates	5504	\$768.53
6	6.	053-500-19S	Countryside Estates	5504	\$768.53
			Countryside Estates	5504	\$768.53
			Countryside Estates	5504	\$768.53
					\$768.53
			Countryside Estates	5504	
7	0.	053-500-25S	Countryside Estates	5504	\$768.53
7	1.	053-500-29S	Countryside Estates	5504	\$768.53
7	2.	053-500-30S	Countryside Estates	5504	\$768.53
		053-500-31S	Countryside Estates	5504	\$768.53
			Countryside Estates	5504	\$768.53
		053-500-32S	A TOTAL CONTRACTOR OF THE CONT		
7	5.	053-500-33S	Countryside Estates	5504	\$768.53
7	6.	053-500-34S	Countryside Estates	5504	\$768.53
7	7.	053-500-35S	Countryside Estates	5504	\$768.53
		053-500-36S	Countryside Estates	5504	\$768.53
			Countryside Estates	5504	\$768.53
		053-500-37S			
8	30.	053-500-38S	Countryside Estates	5504	\$768.53
8	31.	053-500-40S	Countryside Estates	5504	\$768.53
8	32.	053-500-42S	Countryside Estates	5504	\$768.53
		053-500-43S	Countryside Estates	5504	\$768.53
		053-500-44S	Countryside Estates	5504	\$768.53
				5504	\$768.53
		053-500-45S	Countryside Estates		
8	36.	053-500-46S	Countryside Estates	5504	\$768.53
8	37.	053-500-47S	Countryside Estates	5504	\$768.53
8	38.	053-500-48S	Countryside Estates	5504	\$768.53
	39.	053-500-49S	Countryside Estates	5504	\$768.53
			the second of th	5504	\$768.53
	90.	053-500-50S	Countryside Estates		
9	91.	053-500-51S	Countryside Estates	5504	\$768.53
9	92.	053-500-52S	Countryside Estates	5504	\$768.53
g	93.	053-500-53S	Countryside Estates	5504	\$768.53
	94.	053-500-54S	Countryside Estates	5504	\$768.53
	95.	053-500-55S	Countryside Estates	5504	\$768.53
		The Park of the Control of the Contr		5504	\$768.53
	96.	053-500-57S	Countryside Estates		
9	97.	053-500-58S	Countryside Estates	5504	\$768.53
9	98.	053-500-59S	Countryside Estates	5504	\$768.53
ç	99.	053-500-60S	Countryside Estates	5504	\$768.53
10	00.	053-511-01S	Country Meadows	5397	\$768.53
	01.	053-511-02S	Country Meadows	5397	\$768.53
			ALL PLANTS OF WAR CONTRACTOR OF THE CONTRACTOR O	5397	\$768.53
	02.	053-511-03S	Country Meadows		
	03.	053-511-04S	Country Meadows	5397	\$768.53
10	04.	053-511-05S	Country Meadows	5397	\$768.53
10	05.	053-511-06S	Country Meadows	5397	\$768.53
	06.	053-511-07S	Country Meadows	5397	\$768.53
	07.	053-511-09S	Country Meadows	5397	\$768.53
				5397	\$768.53
	08.	053-511-12S	Country Meadows		\$768.53
10	09.	053-511-13S	Country Meadows	5397	
1	10.	053-511-14S	Country Meadows	5397	\$768.53
1	11.	053-512-01S	Country Meadows	5397	\$768.53
	12.	053-512-04S	Country Meadows	5397	\$768.53
			Country Meadows	5397	\$768.53
	13.	053-512-07S	Country Meadows Country Meadows	5397	\$768.53
	14.	053-512-08S	CHEMICAL AND STREET, STREET, CONTRACTOR OF STREET, STR		
1	15.	053-513-05S	Country Meadows	5397	\$768.53
1	16.	053-513-10S	Country Meadows	5397	\$768.53
	17.	053-513-11S	Country Meadows	5397	\$768.53
	18.	053-513-12S	Country Meadows	5397	\$768.53
			Country Meadows	5397	\$768.53
	19.	053-513-13S			\$768.53
	20.	053-514-03S	Country Meadows	5397	
1	21.	053-514-04S	Country Meadows	5397	\$768.53
1	22.	053-515-01S	Country Meadows	5397	\$768.53
	23.	053-515-02S	Country Meadows	5397	\$768.53
	24.	053-515-03S	Country Meadows	5397	\$768.53
			Country Meadows	5397	\$768.53
	25.	053-515-04S	The second secon		
1	26.	053-515-05S	Country Meadows	5397	\$768.53

127	7 (053-515-06S	Country Meadows	5397	\$768.53
				5397	\$768.53
128			Competition - Opening Competition		
129	9. 0	053-516-02S		5397	\$768.53
130	0. 0)53-516-03S	Country Meadows	5397	\$768.53
13	1. (053-516-05S	Country Meadows	5397	\$768.53
13:			•	5485	\$768.53
				5485	\$768.53
13:			•		
134	4. 1	136-350-30	Timber Ridge	5485	\$768.53
13	5. 1	136-360-25	Timber Ridge	5485	\$768.53
130	6	136-360-27	Timber Ridge	5485	\$768.53
13			Timber Ridge	5485	\$768.53
			1 10 10 10 10 10 10 10 10 10 10 10 10 10		\$768.53
13			Timber Ridge	5485	
13	9. ′	136-371-09	Quartz Mountain	5276	\$768.53
14	0.	136-371-15	Quartz Mountain	5276	\$768.53
14	1 '	136-371-17	Quartz Mountain	5276	\$768.53
14		136-372-12	Quartz Mountain	5276	\$768.53
					\$768.53
14		136-372-24	Quartz Mountain	5276	
14	4.	136-373-02	Quartz Mountain	5276	\$768.53
14	5.	136-373-05	Quartz Mountain	5276	\$768.53
14		136-375-05	Quartz Mountain	5276	\$768.53
			Quartz Mountain	5276	\$768.53
14		136-375-06			
14	8.	136-375-07	Quartz Mountain	5276	\$768.53
14	9.	136-375-12	Quartz Mountain	5276	\$768.53
15	0.	136-375-13	Quartz Mountain	5276	\$768.53
15		136-375-17	Quartz Mountain	5276	\$768.53
				5276	\$768.53
15		136-375-19	Quartz Mountain		
15	3.	136-375-22	Quartz Mountain	5276	\$768.53
15	54.	136-375-26	Quartz Mountain	5276	\$768.53
15	55	136-375-30	Quartz Mountain	5276	\$768.53
		136-375-33	Quartz Mountain	5276	\$768.53
15					
15	57.	136-390-13	Tract No. 5990	5990	\$768.53
15	58.	136-390-21	Tract No. 5990	5990	\$768.53
15	59.	136-390-22	Tract No. 5990	5990	\$768.53
		136-390-24	Tract No. 5990	5990	\$768.53
			Tract No. 5990	5990	\$768.53
		136-390-25			
16	32.	136-390-26	Tract No. 5990	5990	\$768.53
16	33.	136-390-27	Tract No. 5990	5990	\$768.53
16	64.	136-390-28	Tract No. 5990	5990	\$768.53
		136-400-44	Tract No. 5990	5990	\$768.53
				5990	\$768.53
		136-400-45	Tract No. 5990		
16	37.	136-400-46	Tract No. 5990	5990	\$768.53
16	38.	300-630-01S	Granite Crest	4870	\$768.53
16	39.	300-630-02S	Granite Crest	4870	\$768.53
		300-630-03S	Granite Crest	4870	\$768.53
					\$768.53
		300-630-04S	Granite Crest	4870	
17	72.	300-630-05S	Granite Crest	4870	\$768.53
17	73.	300-630-06S	Granite Crest	4870	\$768.53
		300-630-07S	Granite Crest	4870	\$768.53
			Granite Crest	4870	\$768.53
	75.	300-630-08S			
17		300-630-09S	Granite Crest	4870	\$768.53
17	77.	300-630-10S	Granite Crest	4870	\$768.53
	78.	300-630-12S	Granite Crest	4870	\$768.53
	79.	300-630-13S	Granite Crest	4870	\$768.53
		300-630-15S	Granite Crest	4870	\$768.53
	80.				
	81.	300-630-16S	Granite Crest	4870	\$768.53
18	82.	300-630-17S	Granite Crest	4870	\$768.53
18	83.	300-630-18S	Granite Crest	4870	\$768.53
	84.	300-630-19S	Granite Crest	4870	\$768.53
				4870	\$768.53
	85.	300-630-20S	Granite Crest		
18	86.	300-630-21S	Granite Crest	4870	\$768.53
18	87.	300-630-22S	Granite Crest	4870	\$768.53
	88.	300-630-23S	Granite Crest	4870	\$768.53
	89.	300-630-24S	Granite Crest	4870	\$768.53
					\$768.53
	90.	300-630-25S	Granite Crest	4870	
1:	91.	300-641-01S	Granite Crest	4870	\$768.53
1	92.	300-641-02S	Granite Crest	4870	\$768.53
	93.	300-641-03S	Granite Crest	4870	\$768.53
			Granite Crest	4870	\$768.53
	94.	300-641-04S			
	95.	300-641-05S	Granite Crest	4870	\$768.53
1	96.	300-641-06S	Granite Crest	4870	\$768.53
	97.	300-641-07S	Granite Crest	4870	\$768.53
	98.	300-641-08S	Granite Crest	4870	\$768.53
				4870	\$768.53
	99.	300-641-09S	Granite Crest		
2	200.	300-641-10S	Granite Crest	4870	\$768.53
2	201.	300-641-11S	Granite Crest	4870	\$768.53

202	300-641-12S	Granite Crest	4870	\$768.53
202.				
203.	300-641-13S	Granite Crest	4870	\$768.53
204.	300-641-14S	Granite Crest	4870	\$768.53
		Granite Crest	4870	\$768.53
205.	300-641-15S			
206.	300-641-16S	Granite Crest	4870	\$768.53
207.	300-642-01S	Granite Crest	4870	\$768.53
		Granite Crest	4870	\$768.53
208.	300-642-02S			
209.	300-642-05S	Granite Crest	4870	\$768.53
210.	300-642-06S	Granite Crest	4870	\$768.53
211.	300-642-07S	Granite Crest	4870	\$768.53
212.	300-643-01S	Granite Crest	4870	\$768.53
		Granite Crest	4870	\$768.53
213.	300-643-02S			
214.	300-643-03S	Granite Crest	4870	\$768.53
215.	300-643-04S	Granite Crest	4870	\$768.53
				\$768.53
216.	300-643-06S	Granite Crest	4870	
217.	300-643-07S	Granite Crest	4870	\$768.53
218.	300-643-08S	Granite Crest	4870	\$768.53
219.	300-643-09S	Granite Crest	4870	\$768.53
220.	300-643-10S	Granite Crest	4870	\$768.53
			4870	\$768.53
221.	300-643-12S	Granite Crest		
222.	300-643-13S	Granite Crest	4870	\$768.53
223.	300-643-14S	Granite Crest	4870	\$768.53
224.	300-643-15S	Granite Crest	4870	\$768.53
225.	300-643-16S	Granite Crest	4870	\$768.53
		Granite Crest	4870	\$768.53
226.	300-643-17S			
227.	300-643-18S	Granite Crest	4870	\$768.53
228.	300-643-198	Granite Crest	4870	\$768.53
229.	300-643-20S	Granite Crest	4870	\$768.53
230.	300-643-21S	Granite Crest	4870	\$768.53
			4870	\$768.53
231.	300-643-22S	Granite Crest		
232.	300-643-23S	Granite Crest	4870	\$768.53
233.	300-643-24S	Granite Crest	4870	\$768.53
234.	300-643-26S	Granite Crest	4870	\$768.53
235.	300-643-27S	Granite Crest	4870	\$768.53
		Granite Crest	4870	\$768.53
236.	300-643-28S			
237.	300-643-29S	Granite Crest	4870	\$768.53
238.	300-643-30S	Granite Crest	4870	\$768.53
239.	300-643-31S	Granite Crest	4870	\$768.53
240.	300-643-32S	Granite Crest	4870	\$768.53
		Granite Crest	4870	\$768.53
241.	300-644-01S			
242.	300-644-02S	Granite Crest	4870	\$768.53
243.	300-644-03S	Granite Crest	4870	\$768.53
244.	300-644-04S	Granite Crest	4870	\$768.53
245.	300-644-05S	Granite Crest	4870	\$768.53
		Granite Crest	4870	\$768.53
246.	300-644-06S			
247.	300-644-08S	Granite Crest	4870	\$768.53
248.	300-644-09S	Granite Crest	4870	\$768.53
		Granite Crest	4870	\$768.53
249.	300-644-10S			
250.	300-644-12S	Granite Crest	4870	\$768.53
251.	300-644-13S	Granite Crest	4870	\$768.53
				\$768.53
252.	300-644-14S	Granite Crest	4870	
253.	300-650-01S	Granite Crest	4870	\$768.53
254.	300-650-02S	Granite Crest	4870	\$768.53
255.	300-650-03S	Granite Crest	4870	\$768.53
256.	300-650-04S	Granite Crest	4870	\$768.53
257.	300-650-05S	Granite Crest	4870	\$768.53
258.	300-650-06S	Granite Crest	4870	\$768.53
259.	300-650-07S	Granite Crest	4870	\$768.53
260.		Granite Crest	4870	\$768.53
261.	300-650-09S	Granite Crest	4870	\$768.53
262.	300-650-10S	Granite Crest	4870	\$768.53
		Granite Crest	4870	\$768.53
263.				
264.	300-650-12S	Granite Crest	4870	\$768.53
265.		Granite Crest	4870	\$768.53
266.	300-650-14S	Granite Crest	4870	\$768.53
267.	300-650-15S	Granite Crest	4870	\$768.53
		Granite Crest	4870	\$768.53
268.				
269.	300-650-17S	Granite Crest	4870	\$768.53
270.		Granite Crest	4870	\$768.53
			4870	\$768.53
271.	300-650-19S	Granite Crest		
272.	300-650-20S	Granite Crest	4870	\$768.53
		Granite Crest	4870	\$768.53
273.				
274.	300-650-22S	Granite Crest	4870	\$768.53
275.		Granite Crest	4870	\$768.53
		Granite Crest	4870	\$768.53
276.	300-650-24S	Granite Crest	4070	Ψ100.00

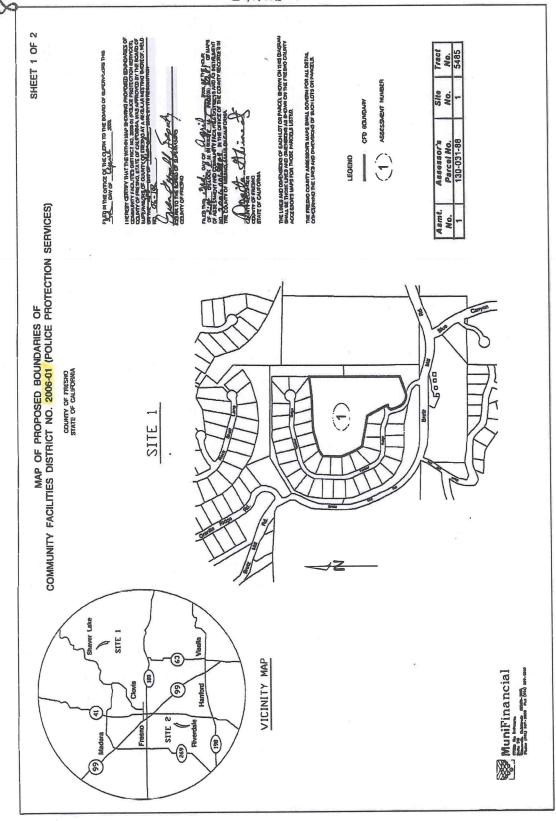
	222 252 252	0	1070	6700 FO
277.	300-650-25S	Granite Crest	4870	\$768.53
278.	300-650-26S	Granite Crest	4870	\$768.53
279.	300-650-27S	Granite Crest	4870	\$768.53
				\$768.53
280.	300-650-28S	Granite Crest	4870	
281.	300-650-29S	Granite Crest	4870	\$768.53
282.	300-650-30S	Granite Crest	4870	\$768.53
283.	300-650-31S	Granite Crest	4870	\$768.53
284.	300-660-01S	Granite Crest	4870	\$768.53
285.	300-660-02S	Granite Crest	4870	\$768.53
		Granite Crest	4870	\$768.53
286.	300-660-03S			
287.	300-660-04S	Granite Crest	4870	\$768.53
288.	300-660-05S	Granite Crest	4870	\$768.53
289.	300-660-06S	Granite Crest	4870	\$768.53
290.	300-660-07S	Granite Crest	4870	\$768.53
291.	300-660-08S	Granite Crest	4870	\$768.53
292.	300-660-10S	Granite Crest	4870	\$768.53
293.	300-660-11S	Granite Crest	4870	\$768.53
294.	300-660-12S	Granite Crest	4870	\$768.53
295.	300-660-13S	Granite Crest	4870	\$768.53
			4870	\$768.53
296.	300-660-14S	Granite Crest		
297.	300-660-15S	Granite Crest	4870	\$768.53
298.	300-660-16S	Granite Crest	4870	\$768.53
299.	300-660-17S	Granite Crest	4870	\$768.53
300.	300-660-18S	Granite Crest	4870	\$768.53
301.	300-660-19S	Granite Crest	4870	\$768.53
302.	300-660-20S	Granite Crest	4870	\$768.53
				\$768.53
303.	300-660-21S	Granite Crest	4870	8 = 100
304.	300-660-22S	Granite Crest	4870	\$768.53
305.	300-660-23S	Granite Crest	4870	\$768.53
	300-660-24S	Granite Crest	4870	\$768.53
306.				
307.	300-660-25S	Granite Crest	4870	\$768.53
308.	300-660-26S	Granite Crest	4870	\$768.53
309.	300-660-27S	Granite Crest	4870	\$768.53
310.	300-660-29S	Granite Crest	4870	\$768.53
311.	300-660-30S	Granite Crest	4870	\$768.53
312.	300-660-31S	Granite Crest	4870	\$768.53
313.	300-660-32S	Granite Crest	4870	\$768.53
314.	300-660-33S	Granite Crest	4870	\$768.53
315.	300-660-36S	Granite Crest	4870	\$768.53
316.		Granite Crest	4870	\$768.53
	300-671-03S			
317.	300-671-04S	Granite Crest	4870	\$768.53
318.	300-671-05S	Granite Crest	4870	\$768.53
319.	300-671-06S	Granite Crest	4870	\$768.53
		NEW ROOM CONTRACTOR		
320.	300-671-08S	Granite Crest	4870	\$768.53
321.	300-672-02S	Granite Crest	4870	\$768.53
322.	300-672-03S	Granite Crest	4870	\$768.53
			4870	\$768.53
323.	300-672-07S	Granite Crest		
324.	300-672-09S	Granite Crest	4870	\$768.53
325.	300-672-10S	Granite Crest	4870	\$768.53
	Control Manager (Manager)	Granite Crest	4870	\$768.53
326.	300-673-01S			
327.	300-673-02S	Granite Crest	4870	\$768.53
328.	300-673-03S	Granite Crest	4870	\$768.53
329.	300-673-05S	Granite Crest	4870	\$768.53
		Granite Crest	4870	\$768.53
330.	300-673-06S			And the second second
331.	300-674-03S	Granite Crest	4870	\$768.53
332.	300-681-01S	Granite Crest	4870	\$768.53
333.	300-681-02S	Granite Crest	4870	\$768.53
			4870	\$768.53
334.	300-681-03S	Granite Crest		28-CR 28-CR-28-CR-28-C
335.	300-681-04S	Granite Crest	4870	\$768.53
336.	300-681-05S	Granite Crest	4870	\$768.53
		Granite Crest	4870	\$768.53
337.	300-681-06S			
338.	300-682-07S	Granite Crest	4870	\$768.53
339.	300-682-08S	Granite Crest	4870	\$768.53
340.	300-684-10S	Granite Crest	4870	\$768.53
341.	300-684-11S	Granite Crest	4870	\$768.53
342.	300-684-12S	Granite Crest	4870	\$768.53
343.	300-684-13S	Granite Crest	4870	\$768.53
344.	300-684-14S	Granite Crest	4870	\$768.53
345.	300-684-15S	Granite Crest	4870	\$768.53
346.	300-684-17S	Granite Crest	4870	\$768.53
				\$768.53
347.	300-684-18S	Granite Crest	4870	
348.	300-684-19S	Granite Crest	4870	\$768.53
349.	300-684-20S	Granite Crest	4870	\$768.53
		Granite Crest	4870	\$768.53
350.	300-684-21S			
351.	300-684-24S	Granite Crest	4870	\$768.53

352.	300-684-25S	Granite Crest	4870	\$768.53
353.	309-390-01	Red Hawk	5126	\$768.53
354.	309-390-02	Red Hawk	5126	\$768.53
355.	309-390-03	Red Hawk	5126	\$768.53
356.	309-390-04	Red Hawk	5126	\$768.53
357.	309-390-05	Red Hawk	5126	\$768.53
358.	309-390-06	Red Hawk	5126	\$768.53
359.	309-390-07	Red Hawk	5126	\$768.53
360.	309-390-08	Red Hawk	5126	\$768.53
361.	309-390-09	Red Hawk	5126	\$768.53
362.	309-390-10	Red Hawk	5126	\$768.53
363.	309-390-11	Red Hawk	5126	\$768.53
364.	309-390-12	Red Hawk	5126	\$768.53
365.	309-390-13	Red Hawk	5126	\$768.53
366.	309-390-14	Red Hawk	5126	\$768.53
367.	309-390-15	Red Hawk	5126	\$768.53
368.	309-390-18	Red Hawk	5126	\$768.53
369.	309-390-19	Red Hawk	5126	\$768.53
370.	309-390-20	Red Hawk	5126	\$768.53
371.	309-390-21	Red Hawk	5126	\$768.53
371.	309-390-22	Red Hawk	5126	\$768.53
373.	309-390-23	Red Hawk	5126	\$768.53
374.	309-390-24	Red Hawk	5126	\$768.53
375.	309-390-25	Red Hawk	5126	\$768.53
376.	309-390-26	Red Hawk	5126	\$768.53
377.	309-390-27	Red Hawk	5126	\$768.53
378.	309-390-28	Red Hawk	5126	\$768.53
379.	309-390-29	Red Hawk	5126	\$768.53
380.	309-390-30	Red Hawk	5126	\$768.53
381.	309-390-31	Red Hawk	5126	\$768.53
382.	309-400-01	Red Hawk	5126	\$768.53
383.	309-400-02	Red Hawk	5126	\$768.53
384.	309-400-02	Red Hawk	5126	\$768.53
385.	309-400-07	Red Hawk	5126	\$768.53
386.	309-400-09	Red Hawk	5126	\$768.53
387.	309-400-13	Red Hawk	5126	\$768.53
388.	309-400-14	Red Hawk	5126	\$768.53
389.	309-400-15	Red Hawk	5126	\$768.53
390.	309-400-16	Red Hawk	5126	\$768.53
391.	309-400-17	Red Hawk	5126	\$768.53
392.	309-400-17	Red Hawk	5126	\$768.53
393.	309-410-23 (x2)	Hatfield	5334	\$1,537.06
393. 394.	309-410-25 (XZ)	Hatfield	5334	\$768.53
395.	309-410-26	Hatfield	5334	\$768.53
395. 396.	309-410-27	Hatfield	5334	\$768.53
396. 397.	309-410-28	Hatfield	5334	\$768.53
397.	580-140-02	Chelsea Downs	5955	\$768.53
380.	300-140-02	Choloca Bowns	TOTAL	\$306,643.47
				+,

- The specific amount(s) of the Special Tax, above, are at the "Adopted Rate(s)" (as that term is defined in the resolution of the Board of Supervisors to which this certificate relates) of the Special Tax of the District for such land use classification and description, all of which I have calculated according to the Special Tax Rate and Method of Apportionment of the District.
- Each of the capitalized terms in this certificate that is not defined in this certificate has the meaning given to it in the Special Tax Rate and Method of Apportionment of the District. All documents referred to in this certificate are on file with the Sheriff-Coroner's Business Office (2200 Fresno Street, Fresno, California 93717), and are available for inspection by the public during the regular business hours of that office.

Ву	Buldonero	Berlier	Date:	6-9-2020
for	Thomas Trester	,		

Note: If the proposed special tax includes an odd number of cents, then the amount of the tax collected will be slightly different. This is due to the Auditor-Controller/Treasurer-Tax Collector's statutory process for collection, in which an odd number may not be entered on the tax roll because the amount must be divisible by two (for two payment installments). Pursuant to Revenue and Taxation Code section 2152.5, the odd cent will be dropped to make an even number that will then be the actual amount collected. This will result in the total special tax collected being a few dollars lower than the proposed amount that goes to the Board.



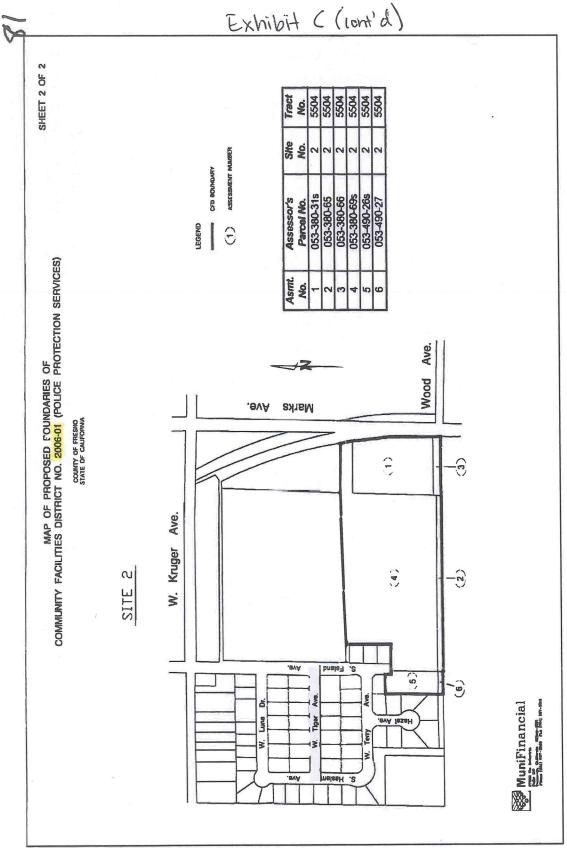


EXhibit ((cont'd) ISA CADPILE, OSOLODIO SHEET 1 OF 4 SITE 1 20. TO THE STATE AND AND SINCE DAY OF COLUMN TO RECEIVED OF SACRESS NO. THE FRESH CLIPTY AMERICA'S MAPS SALL CONCR. FOR ALL CRIPAL CONCR. FOR LINES AND CRIPACITY SALL CONCR. VICINITY MAP
NOT TO SCULE Fa S 82 Shirt and Saveragent MAP OF PROPOSED BOUNDARIES OF COMMUNITY FACILITIES DISTRICT NO. 2006-01 ANNEXATION 1A (POLICE PROTECTION SERVICES) Θ SITE 1 SWET LEANE

1

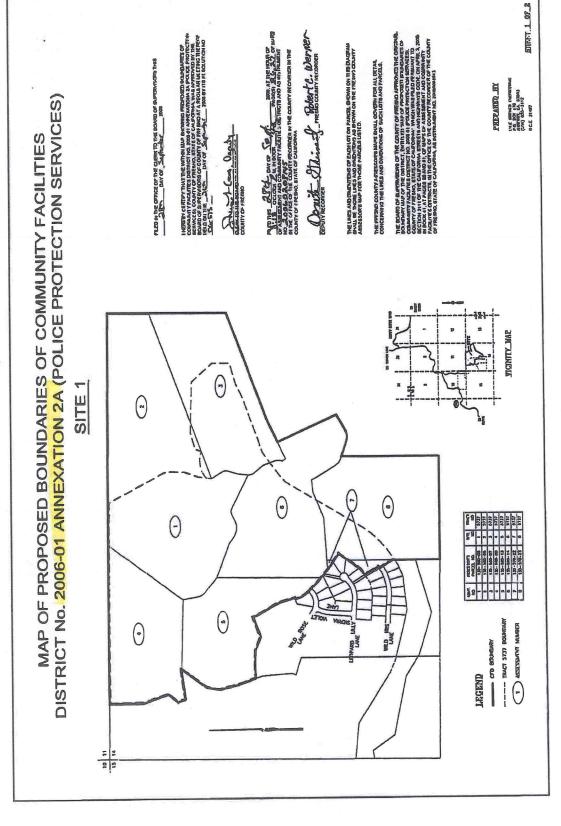
1

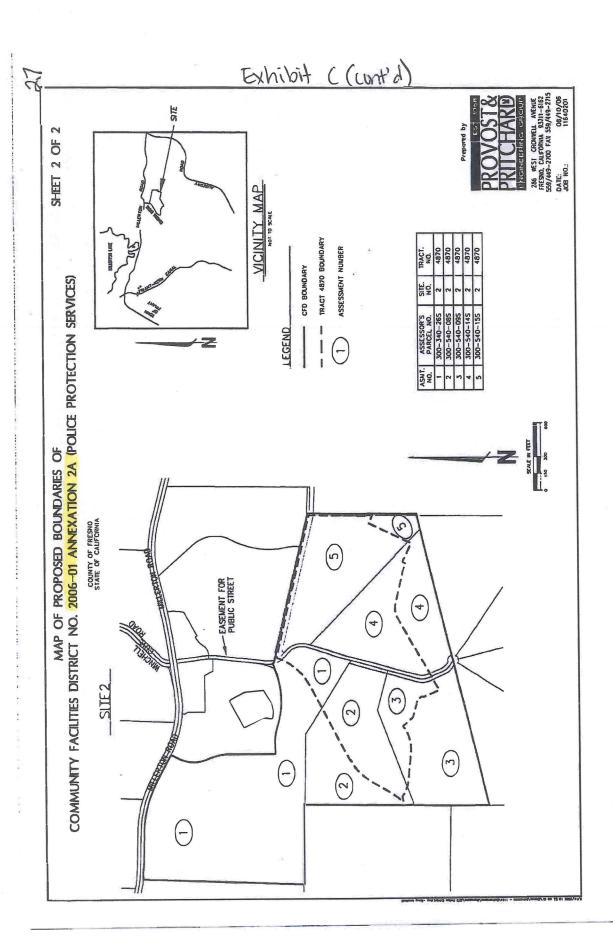
Exhibit ((wont'd) SHEET 3 OF 4 MAP OF PROPOSED BOUNDARIES OF COMMUNITY FACILITIES DISTRICT NO. 2006—01 ANNEXATION 14 (POLICE PROTECTION SERVICES) 0 STE3 OD BOUNDURY

ASSESSMENT NUMBER 31.00 mg LEGEND COUNTY OF THE SWO STATE OF CHATCHEN Social of the second (2) 200 2/2 2000 0 28 wt 20 65 08 06-1 10 02 1 PROJECT LOCATION VICINITY MAP NO SCALE PRECISION

SHEET 4 OF 4 R. W. Greenwood Associates, Inc. CIVIL ENGINEERING LAND SURVEYING THAT COLUMN 181 COLUMN MAP OF PROPOSED BOUNDARIES OF COMMUNITY FACILITIES DISTRICT No. 2006-01 ANNEXATION 1A (POLICE PROTECTION SERVICES) TRUCT NO. M 216 ASSESSMENT MAMERY LRCEND COUNTY OF FRESHO STATE OF CALIFORNIA Θ STREET BRADLEY SITE 4 0

MAP OF PROPOSED BOUNDARIES OF ANNEXATION MAP No. 1B OF COMMUNITY FACILITIES DISTRICT No. 2006-01 (POLICE PROTECTION SERVICES)
COUNTY OF FRESNO, STATE OF CALIFORNIA A MEBRASKA THE SAN BOURDATE LEGDAD: CTO BOURDARY





THE BOARD OF SUPERVISORS OF THE COULMTY OF FRESHO JAPPROVED THE ORIGINAL BOUNDARY MUC OT THE PROSTRECT, EMPTILES "MAY OF RADOPESEE BOUNDARIES OF COULMINITY FACILITIES DISTRICT NO. 2006-01 (POLICE PROTECTION SERVICES), CONFORMY, WHICH WAS FILED UNSULANT TO SECTION 311 OF THE CULTURENE SIFERIES AND HIGHWAYS CODE, ON HARD, 3, 2006, HI BOOK 41, AT PACES 80 AND 81 OF MAYS OF ASSESSMENT AND COMMUNITY FACILITIES DISTRICTS. IN THE OFFICE OF THE COUNTY RECORDER OF THE COUNTY SECRICES AND STAFF OF CALIFORNIA, AS INSTRUMENT NO. 20090069943. I, HEREBY CERTIFY THAT THE WITHIN LAWS SHOWING BOUNDARIES OF ANNEXATION NO. 7A OF COMMUNITY MACHINES SHEETING, STORE OF CALIFORNIA, WAS APPROVED BY THE BOARD OF SUPERNOSES OF THE COUNTY OF FRESSNO, TA' A REGULAR METING THEREOF HELO ON THE LIST DAY OF TREPARED. SHEET 1 OF 3 SHEETS MAPS OF ASSESSMENT AND COMMUNITY THE LINES AND DIMENSIONS OF EACH LOT OR PARCEL SHOWN ON THIS DUGGAM SHALL BE THOSE LINES AND DIMENSIONS AS SHOWN ON THE FRESMO COLUNTY ASSESSOR'S MAP FOR THOSE PARCELS LISTED. THE FRESHO COUNTY ASSESSOR'S WAP SHALL GOVERN FOR ALL DETAIL CONCERNING THE LINES AND DIMENSIONS OF SUCH LOTS AND PARCELS. FIGO THE 10TH DAY OF SABET TO SOLE AT THE HOUR OF WAYS OF A FACILITIES DISTRICTS AND AS INSTRUMENT IN SABLACE OFFICE OF THE COUNT RECORDER IN THE COUNTY OF PRESING. STATE OF CAULTONING. FILED IN THE OFFICE OF THE CIERK TO THE BOARD OF SUPERVISORS THIS Vicinity N FRESNO COUNTY RECORDER 35 25 TRACT 5305 BOUNDARY/CFD BOUNDARY 10ACT MAP No. 5305 5305 TRACT 530S LOT LINES ASSESSMENT NUMBER NOT A PART ASMI. ASSESSOR'S No. PARCEL No. 1 130-430-32 2 130-430-45 ANNEXATION MAP NO. 7A OF COMMUNITY FACILITIES DISTRICT NO. 2006-01 (POLICE PROTECTION SERVICES), COUNTY OF FRESNO, CALIFORNIA LEGEND 0 N.A.P. 240 SITE 1 120' Scole: 1" = 120' Woody Lane STRAHM ENGINEERING ASSOCIATES, INC. 5100 N. SIMB SI. # 117, FRESNO CA. 93710 PH. (559) 227-9690 FAX (559) 227-9860 0 PREPARED BY: STATE MIGHWAY 168

Renome : c:\prejecta\erorm\cree \$\tm5690\tm38\$0.deg

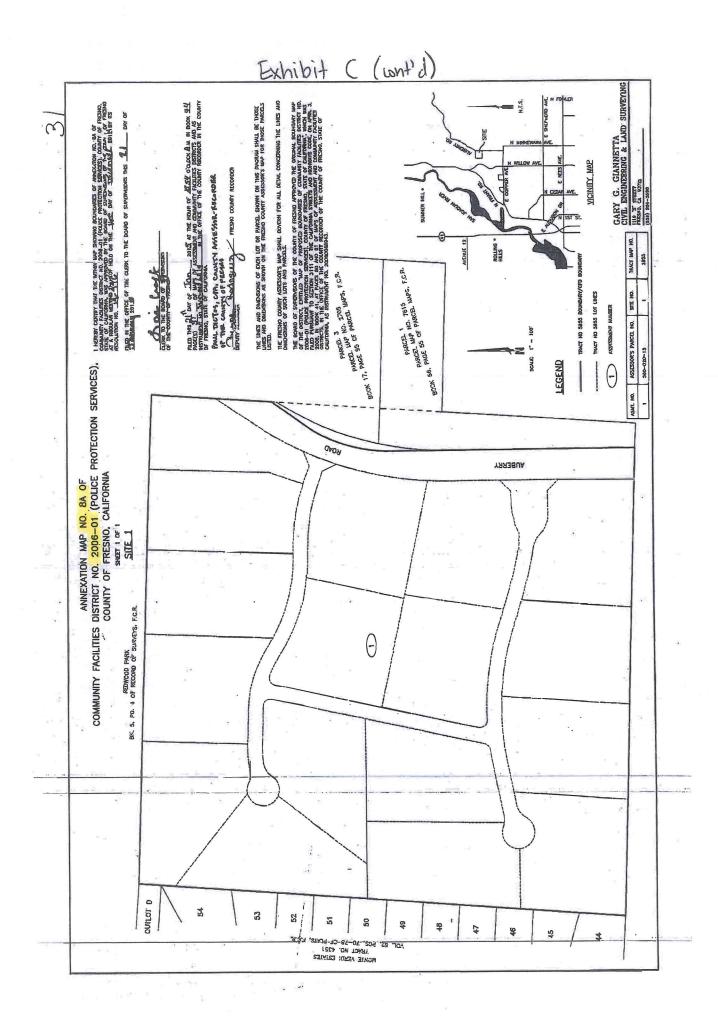


Exhibit C (cont'd) I, HEREN CERTRY THAT THE WITHIN MAP SHOWNG BOUNDARIES OF ANHEOATION NO. BB OF COMMUNITY WAS APPRICED BY THE 2004-OF OF OLUCINA SECTION OF PRESSIO, STATE OF PURCHANK WAS APPRICED BY THE BOADO OF SUPERVISIOS OF THE COLUMN OF PRESSION OF A THE COLUMN OF THE THE BOARD OF SUPERVISORS OF THE COUNTY OF PRESNO APPROVED THE ORIGINAL BOUNDARY MAP OF THE PRESNO APPROVED THE ORIGINAL BOUNDARY MAP OF THE ORIGINAL SUPPLIES OF COMMUNITY PACIFIES DESTRUCT OR SUPPLIES. THE ORIGINAL WITH THE WAS PLED PURSUANT TO SECTION AT 1,3 COS HE WORK 41, AT PACES DO AND BY THE ORIGINAL TO SECTION BY THE ORIGINAL TO SECTION BY OF ASSESSMENT AND COMMUNITY FACILITIES DESTRUCTS. IN THE ORIGINAL PRESNO, STATE OF CALFORNIN, AS INSTRUMENT NO. 20090088913. PLED THIS LE DAY OF LEGILIARIES AND THE HOUR OF WAS OF ASSESSAIDIT AND COMMUNITY WE GRACE STREAM OF AN WITHWATTH NO. 2015. AND WAS OF W SHEET 1 OF 1 SHEETS THE LIHES AND DMERSIONS OF EACH LOT OR PARCEL SHOWN ON THIS DWARM SWILL BE THOSE LINES AND DIMENSIONS AS SHOWN ON THE FRESHO COUNTY ASSESSOR'S MAP FOR THOSE PARCELS LISIED. THE FRESHO COUNTY ASSUSCIT'S MAP SHALL, COVERN FOR ALL DETAIL, CONCERNING THE LINES AND DIMENSIONS OF SUCH LOTS AND PARCELS. PULD IN THE OFFICE OF THE OLEBY TO THE BOARD OF SUPERNSORS THIS Beurr Richards Paul Detasi Roorder TRACT 5888 AND REMAINDER/CFD BOUNDARY TRACT 5088 LOT LINES ASSESSMENT NUMBER ANNEXATION MAP NO. 68 OF COMMUNITY FACILITIES DISTRICT NO. 2006-01 (POLICE PROTECTION SERVICES), COUNTY OF FRESNO, STATE OF CALIFORNIA LEGEND 0 EXHIBIT A SITE #3 REMAINDER 200 0 200° 200° STATE HWY. 168 STRATM ENGINEERING ASSOCIATES, INC. 5100 M. Shim St. # 117. FRESHO CA. 93710 PH. (559) 227-9690 FAX (559) 227-6660 PREPARED BY: SW7 ONO. Port date : 8/3/2014

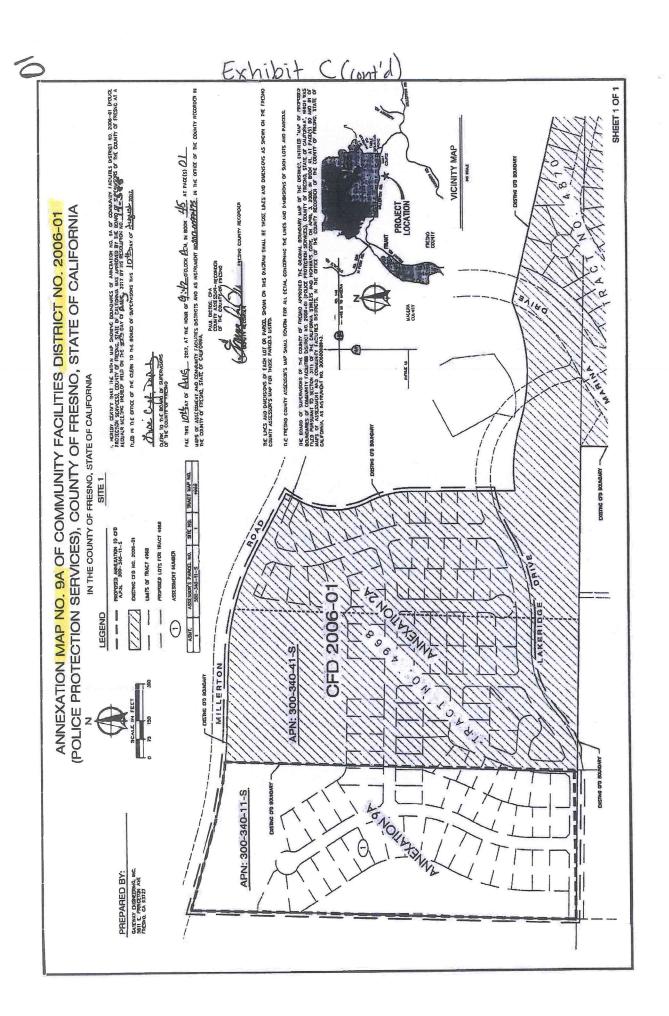


Exhibit C

EXHIBIT A

(POLICE PROTECTION SERVICES), COUNTY OF FRESNO, STATE OF CALIFORNIA ANNEXATION MAP NO. 104 OF COMMUNITY FACILITIES DISTRICT NO. 2006-01

IN THE COUNTY OF FRESING, STATE OF CALFORNIA

CIAII ENGINEESING' INC

I REST CLIFT HIS IN THE WAY OF STORES STANDINGS HE IN TOWNST THE OF THE STORES THE PARTY STANDING CLARK OF FREID, SHE OF JUSTICAL ALL WAYNES IN THE STANDING OF STORESSES OF HE STANDING OF THE STANDING OF TH

ALD M M CHIC OF M CAM TO ME BORD OF SERVENT THE TATE ON OF MERIAL. MIS

Chair Court Don't

ne no 29 th y dideil, and a ne now o 33.47 order las a now "As a north Signed a ne dount brought a to the north or early sound or have, and or darent

FRESHO

NAMESCATION MAP NO. 10A SITE 1

Øg.

WAS IN ACCOUNTS FROM SOLL FEES FER FER FER

HALL GEODEN, OR PROPERTY OF PR

HE LASS AND RUNGEDS OF GLOU LOT OF PRINT SIGNS IN THIS ENCHW SIVEL AT FROST UNIS AND ARCHARDS AS SHOWN ON HE FRESTO COUNTY BE FRESH COMPT ASSESSED WE SALL OMORN FOR ALL REFUL CONCIDENG THE LIMES AND DADGEDG OF SACH LOSS MO ANCHES THE EXPOSED BY SECTIONS BY FORCES AT CHORMA DOCUMENT WAY OF INSTITUTION OF CONTROL OF COLUMNAT TO CONTROL OF THE SECTION OF CONTROL OF COLUMNAT, WHERE OF COLUMNAT, WHERE A PROSESS OF COLUMNAT, WHERE OF COLUMNAT, WHERE OF COLUMNAT, WHERE OF COLUMNAT OF COLUMN

8009-017 (655)

1268 W. HERDON SUITE 116

FRESNO, CA 83711

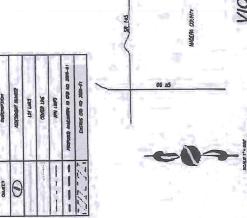
YESEWI CHOUP





1 OF 15

JOS ALBOSEN-15-045



20 PT 07 PT

0 NAMEDIA TRON NO. 10/ 9 0 11

Exhibit C

лника в зинуетик в сиче сисичения 1340 стреет, гребию, слыговии, 93721 781: 559469-1900 глус 190409-151 WWW.Precisioncue.net ONSER PARTENDERS 1 8068-014 (899) RA OY 3/20/19 BADAR TRANS 1388 W. HERDON SUITE 110 ANNEXATION MAP NO. 10A SITE 2 FRESNO, CA 83711 CIAIL ENGINEERING, INC. ASSEM GROUP NUTERTON SPECIFIC PLAN е ната стату или на вина ма ватим велимето е местем на не селима на не селима на метов на селима на метов за не Вели ог желения от не селим на нечала натам натам натам натам на селим 20, во от ДСС), во не на казански на ПС-136 egrech, doart of rejals state of dupunal, eron as rele patients to schot fit is de dupunal state and remes stat, or are, a take at excellent as and be fit und of asset of the under the dupunal as despected as any emers. FREUNISS DISTRICT NO 2005-01 (POLICE PROTECTION THORCT MAP NO SADO THE RELIEF OF PROLIL. 2012 A THE AND OF \$147 DISCOVERS OF THE CONTINUADE A THE COUNT OF THE COUNT OF THE COUNT OF THE COUNTY THE COUNTY OF THE (POLICE PROTECTION SERVICES), COUNTY OF FRESNO, STATE OF CALIFORNIA ANNEXATION MAP NO. 104 OF COMMUNITY FACILITIES DISTRICT NO. 2006-01 SITTENIO ons of the court of frecha periods has calculat account and de has desired, shifted have of prepared becaused of countains FRESHO COUNTY VICINITY MAP HE FRESH CHANT ASSESSORS HAP SALL GRAIN ANY ALL CONCERNS THE LAWS AND BARNISHS OF SACH LOSS AND PARTEL NOT TO SCALE DESTR. CHI DESTR. CHI CHI NE CRAMT OF FRENCE PLES ME PARTIES OF DE CEDIF TO THE FOUND OF SUPPRISEDS THE LEGAL OF BAREL. 2019 THE LINES AND DRODOWING OF FACH LOT OF PHYCEL SHOWN IN THIS DAILOR ONLY BY THOSE LINES AND MADERA COUNTY SED AMERICANS IN ON HOW ADDI-ON DESTRICTION NO. 3605-07 IN THE COUNTY OF FRESING, STATE OF CALIFORNIA ASSESSMENT MANNEY COC OF ROST-OF-18 DEMAIN LINE DESCRIPTION IST INES ANY LOSES SITE WE OBJECT. 0 TRACT 5430 MILLERTON ROAD ANNEXATION NO. 10A 1 0 -EXHIBIT A

EXhibitC

mwing @ Suraetwo @ Covil Enginser 124 O Street, Freeno, California 937 122: 559-469-4515 125: 559-469-4515 See on or or or or CHECKED BY DY 19-205 NAVEXATION MAP NO. 10A SITE 3 CIAIR ENGINEERING INC FRESNO, CA 93711 ASSEMI GROUP METERTON SPECIFIC PLAN The gauge of surveyond of the spool formate the gallary proving have or the spool parabolic or the spool parabolic or the spool parabolic than a servery county of intends south the county, and the spool of the spo è COURT CERRY HAS THE UNBOUTH D'ESTRUCT GROUNDES DE WANDELDE HAS LAS OF COMMENTS BOOK OF CONTROLL OF THE STAND SOUNDE CHARACTER SERVICES OF THE STAND SOUNDE CHARACTER SERVICES OF THE DESIGNATION SERVICES OF THE PROSESSE OF ILE TO SEE BUY ORDER THE WAS TO SEE THE WAS THE WAS THE WAS THE OFFICE OF THE COST OF THE WIE NO (POLICE PROTECTION SERVICES), COUNTY OF FRESNO, STATE OF CALIFORNIA ANNEXATION MAP NO. 104 OF COMMUNITY FACILITIES DISTRICT NO. 2006-01 FRESHO COUNTY VICINITY MAP NOT TO SCALE DATEM TO MEDIE SY SMENDERO DRY SINT JUNIO 18 TAKE RINDRO SIA IA MADIE TEMN 20 LOT KITO 40 BOUSTING DAY SIAT DA THE PATTER STAND STAND AND SHALL OFFICE AND SHALL CONCEDENCE THE LACE AND BINDERING BY SACH LOTS AND FRANCE. COUNTY ASSESSOR - MEDISOR OF THE SOCI MODE COUNTY ונום אי הפ טחתו כי פג בוחי וו הו פטעים פו בהידהימסים מנו למושל בני כי בינהלן, איני FROMED AMEDICAN TO COT INC. 3001-69 DESTIE OTO HER 2008-01 ASSESSMENT NUMBER LESCHIPTION 107 LINES SENTER UNF WW.Leets IN THE COUNTY OF FREEING, STATE OF CALFORNIA CERTIO ---DAGET 9 SVIE 449 Chi Cont Dept TRACT 4968 MILERIDYRADO 0 11111111 EXHIBIT A TRACT 6233 100% NO SUIDE INV

1-4- OF 185 Sec et all sections and a section and a sect SHALE ENGINEERING INC. AUORO MASSA MITESSON SECOND STAN HE DINGS OF ME COUNT OF TICKED ARROAD HE WIRNEY SYNCHY LINE OF THE CHARGON METHOD DEPOYEDS OF DINGSHIN ACKNESS SOTIAL HIS IS NOT AN AND ASSESSION OF A THE ACKNESS SOTIAL HIS THE MEDICAL SHEET SHEET SHEET SHEET HE HEAVEN AND ASSESSION OF A THE ACKNESS SOUND HEAVEN AS WELL AND ASSESSION OF A THE ACKNESS SOUND HEAVEN AS WELL ASSESSION OF A THE ACKNESS SOUND HEAVEN AS WELL ASSESSION AS A SERVICE OF A THE ACKNESS SOUND HEAVEN ASSESSION ASSESSION AS A SERVICE OF A THE ACKNESS SOUND HEAVEN AS WELL ASSESSION AS A SERVICE OF A THE ACKNESS SOUND HEAVEN AS WELL ASSESSION AS A SERVICE OF A THE ACKNESS SOUND HEAVEN AS A SERVICE OF A THE ACKNESS AS A SERVICE OF A THE ACKN , kroer hat he may also been been been accessed in the courser pages on tale in food money, being cours or man, Been to services or to court of these in a present of the finite had to the Roll of the in a security of Rolls. (POLICE PROTECTION SERVICES), COUNTY OF FRESNO, STATE OF CALIFORNIA ANNEXATION MAP NO. 104 OF COMMUNITY FACILITIES DISTRICT NO. 2006-01 BIENG FRESHU COUNTY VICINITY MAP nt pie 2<u>1,0</u> km o DPTI on a se son o <u>31.97 o</u>cum f.a. n. nov. 446... a most fel... nos se possoban po compon podies semas no se ospinor no 2004 III n. pe opine us pe confi no HE THESIG COUNTY ASSESSMENT WAS DAVIL CONDON TOO ALL DEGAL CONCOPPING THE LAND AND SAMPLED OF SUCH LAND FRANCES. NOT TO SCALE Week. MED IN NOTICE OF HE CLEAR TO DE COMO ET SUFFINGERS THE ZATE DAY OF EREAL . TOIR WINERS COUNTY FEDERAL ANGELTHY 10 OTO 10: SEED -01 IN THE COUNTY OF FRESING, STATE OF CALIFORNIA DESTRUCTION OF SHIPP-OF **BESCHETTON** DESTROY WALL 107 1065 APRI LAWES क्राता वह ELEMIT KOM SEL FEES FLE (GEEDIO 0 0 0 O'NE STATE OF THE S ORLECT 0 TITTLE WATER? MILLERTON ROAD MORNINGSIDE MYA 1 ANNEXATION NO. FUR 0 **EXHIBIT A**

9058-000 (855)

BEN SHIP NOONSHIM WASSE

FRESNO, CA 89711

200 V

ENESNO

D STIZ ACT ON PAM HOTTAGNINA

EXHIBIT A

(POLICE PROTECTION SERVICES), COUNTY OF FRESNO, STATE OF CALIFORNIA ANNEXATION MAP NO. 10A OF COMMUNITY FACILITIES DISTRICT NO. 2006-01

Hannu & Sunveynd & Chill Endiheerin 1316 D street, Fresko, Califorhile 1516 September | September | 1317 1517 September | 1317 September | 131

CIVIL ENGINEERING, INC.

IN THE COUNTY OF FRESING, STATE OF CALIFORNIA

I HIGH CITY BUT HE RINK BY SOME BUILDING IT HAVING IN IN OF COMMAN PATIES OTHER AS "1804-01 POLICE TROUTING SOMES, COUNT OF PICES, THE OF CALLERY AS APPARED IT HE PUBLIC HAS A PROSECULAR AS APPARED IT HE PUBLIC HAS OF MENDING IN THE WAY ARREST TO A PERSON OF THE COUNTY OF PROSECULAR AS APPARED IT HE PUBLIC HAS A PROSECULAR AS A PROS

THE OTHER OF HE CLEMENT WE SHOW OF SHOWINGS THE ZAME ON W. SHOLL.

FRESHO

S STIS AUT ON HAM NOTTAX SHAR

WITTERSON SPECIFIC FLAN

ne es ILChe et April. non ne nes es 2:42 vicas La a non 45... n'acris 62... nes e essonale et chamit parez po se senson ne 2015-204523 n'e core e com quard a de com o vissa una a oucosa

EXPLYT FROM 562 FEES PER GL 2758B-1 (t)(c)

THE RISE ROLL PARTY LISTS. HE GHES AND DATINGOINS OF EIGH SON SON HE WORKE SHALL OF THOSE SASSES HE SOUND ON THE HISTORY AND SHALL SHAL

THE STATE OF THE S

MILERTON ROAD

NORNINGSIDE MAY

D DE DELLA DOCUMENTO DE DOCUÇO, DOCUÇO DE DE PORTODO DOCUMUNO OS CONDUCTO POLATOS GONDO DO 2005-01 OTACE PONTACO POR PRESENTE DESCRIPADA DELLA DOCUMENTA AND LAURANT COMO, OF PIRE, A 2006, AN DECO 41, A PRESTO DE NOU DE UN DOS CONDUCTOR ing palan or purpose of the court of medio affecting the distance has to the barrier, softial has of neutral bondours of low as a substance, softially court, or the couldball species all pulsars cour, or effect, as an expensive that the confidences as a present for the confidences.

9029-0++ (699) 1386 W. HERDON SUITE 110

FRESHO, CA 93711

1]"]				70	
ALCIDICARO	DESCRIPTION	ASSESSMENT MARKETA	Saff for	CANTER UNE	SAME THROSE	excepted Averagency to come has 2006-01	EXTRING CRO AND 2008-01.
A STATE OF THE PERSON NAMED IN	DEMECA	9		The second secon	1	\$100 copes comes 500	2777.2012









VICINITY MAP NOT TO SCALE

SMET MARKER.
1 -G- OF | 4GJOS ARMERIET.
19-046

anhinc B surveying & chile engineering 1321 o street, fresho, california 53731 1221 559-249-4500 fra: 559-449-4515 241 50 6-1 011 STUS HOOFIEH (4888) DANIES BY: RA CONCRED BY: DY ANNEXATION MAP NO. 10A SITE 6 SHECKING INC. FRESNO, CA 83711 ANOND IMBEST METERSON SPECIFIC PLAN MARINE FIGURES DEFECT NO 2005-OF (POLICE MOTROSON PAINS, IN 1700 11, AT PACETS) BIT AND BY UF 4075 OF ACKES ь мам сознат он же имы ше всена авканаз от мистен на та панем педав, от выпа то зовот от паса стана у на со соч Восе от волноског от на самит ет паса и те вета пета него, на от не 2008, от отвера, то от называ на 1940в. (POLICE PROTECTION SERVICES), COUNTY OF FRESNO, STATE OF CALIFORNIA ANNEXATION MAP NO. 10A OF COMMUNITY FACILITIES DISTRICT NO. 2006-01 SITE NO SE ENDO OF SUPPLEIS OF HE COURT OF TEXNO ATTENDED THE CHECK, COLARIES OF THE OF THE COLARIES OF THANKES, DATH OF CHECKERS, WE WERE A THOSE SCHOOLS STATES CHECKERS, WHO WERE A THOSE OF THE CHECKERS STATES CHECKERS, WE WE CHECKERS THE CHARGEST THANKES THE CHARGEST THANKES THANKES THE CHARGEST THANKES THANKES THE CHARGEST THANKES THANKES THE CHARGEST THANKES THANKES THANKES THE CHARGEST THANKES THA ASSESSIONS PARCEL NO VICINITY MAP THE LAST ALL DISCOURS OF BLOCK OF ANY IN THE PARTIES NAVI IN THAT CARD AND DISCOURS OF STREET, AND DIS nc po 24th o a Appil, no o one we we 3:47, occor for a post 455, is notice to a come of second to come of the ENGLASSIN or come of the come of the ENGLASSIN of the come of the come of the ENGLASSIN of the come HE WIND CHAIN GESTIPT MP GRUI CHAIN DR 14: WHA CONTINUES OF INIT AND DIRECTOR OF SAN LINE AND PARTIES NOT TO SCALE THE WINE OWICE OF THE COME TO RESERVE THE TANK OF SOCIAL . AND IMUSTAN COUNTY HOPECOD EMECHANIES TO NO NO. 2008-01 IN THE COUNTY OF FRESHQ, STATE OF CALIFORNI costem ore see some on NAMED AND PARTY AND PARTY. DEBORNTRON STATE NO TOL THESE CONTR INE -DEVECT 0 TRACT 4976 ANNEXATION NO. 10A 0 **EXHIBIT A**

anaing o Survering o Civil Endineerin 134 o Street, Cresuo, Caldornia 53731 121: 559-149-4500 - Face 559-454-4515 Waw, Precisionenger SWEET MANNER. | -7 OF. | 46 JOS MANNER. 8028-0PD (855) 19-040 1386 W. HERDON SUITE 110 VANEXATION MAP NO: 10A SITE 7 FRESHO CA 83711 NO SNIESING INC. WITEKLON SPECIFIC PLAN 3.5 HE BURD OF PERCORN PERCORN PROBLING PROMITING PROMITION OF PERCORNING WAS OF PRODUCE OF PERCORNING TO COMMENT FIZHES CORNEL TO THE OF THE PERCORNING PERCORNING FOR COMPLIANCE AND A TOTAL STATES CORNEL TO THE PERCORNING PERCORNING FOR COMPLIANCE AND A TOTAL STATES CORNEL TO THE PERCORNING PERCORNING FOR COMPLIANCE AND A TOTAL OF THE CORNEL TO THE PERCORNING FOR THE PERCORN 1704CT JANE NCS 6140 6140 CIEST SECOND TOOK WHENES LISTED I LIERT CHITT HIS THE WINN WE DENNE COLOMBIA OF ANDLESS HE OF COLOMBIA PROPERTY THE SOCIAL HIS TOOL OF FOUR THE FORMS OF FOUR (POLICE PROTECTION SERVICES), COUNTY OF FRESNO, STATE OF CALIFORNIA ANNEXATION MAP NO. 10A OF COMMUNITY FACILITIES DISTRICT NO. 2006-01 THESAD COUNTY VICINITY MAP THE LATE AND GALDRICKS OF DOOR LOT OF PARKED SHOWN IN THIS DARROW SMLL OF TAKES LATE SATURAGES AS SHOWN ON THE PROPERTY OF HE FRESH COLUMN ASSESSED WIP SMAL DOKINY FOR ALL DEFIRE CONCERNINS HE LAKES AND DIRECTORS OF SACH LAIS AND EVENING Applit. THE HE BELLE OF ABOUT STATE THE THE WAS OF STATE OF DESCRIPTION OF A STATE OF THE THEFT WAS OFF OF THE THEFT. NOT TO SCALE COLUNT ASSESSAR-HETORGE OF THE COLUNT OF PRESSO THE R HE WHAT OF HE CAME TO THE ROUND OF CONTINUEDES AND TOTAL LINE OF BEHIND NOT MONTHS AMONITOR IN CTB MIN 2008-0 HOERA COUNTY regent on my associat ASSESTED WASHINGTON THI COURT DESCHAFINGIA UN TARES ANN LANTS IN THE COUNTY OF FRESING, STATE OF CALIFORNIA CEBENO EXEMPT PROM 561 PEES 166. 6c 27980-1(2)(c) DALBET 9 TRACT 6226 TRACT 4968 . UU ANNEXATION NO. 94 CFD 2006-01 AVINEXATION NO. 18A TRACT 6189 0-0 TRACT 6233 -1006 NORNINGSIDE WAY EXHIBIT A C. 100-5A2 -14

Exhibit C

anning & Sutyveting & Cupil Engine 5775 1236 o Street, Fresho, California 93781 126: 550-449-4500 FMS: 550-449-4575 SHEET HOWERE | 40 OF | 45 ADS MESSER 15045 9008 OF (899) 1389 M. HERDON SUILE 110 ANNEWATION MAP NO. 10A SITE 8 FRESNO, CA 83711 ETAIL ENGINEERING INC MATERIADH SHECKUC HAVIN THE ENDINGED OF THE COMMENTS FROM MYSTOD HE OWNED BETWEEN THE OF THE STREET, WITHOUTH THE OWNED WAS THE ASSETT HE ADMINISTRATED ASSETT HE ADMINISTRATE HACFAND NO. , кагак газат киз та фил им замен вымочка в листам на ки от пишима доска, ка заме ез праве поческие момета, соит от поче ата от наме ез вережен от не премета пот от поче ата от от поче в премето на 18,489. NE 183 SO DE PELL MA 10 THE MAS OF 25 SO COLO EN 18 THE MASS AN THE CO. HE COACH MODEL 18 AN COLOR OF THE CO. THE CO. HE COACH MODEL 18 AN COLOR OF THE CO. THE CO. HE COACH MODEL 18 AN COLOR OF THE CO. THE CO. THE COACH MODEL 18 AN COLOR OF THE COACH MODEL 18 AN C BIENO (POLICE PROTECTION SERVICES), COUNTY OF FRESNO, STATE OF CALIFORNIA ANNEXATION MAP NO. 10A OF COMMUNITY FACILITIES DISTRICT NO. 2006-01 ASSESSORS PARCE MG FRESHO COUNTY VICINITY MAP HE WIS AND BELLISTING OF CADY LOT OF PRICE SHOW HI THIS BELLING HOSE LINGS AND DECISIONS AS SHOWN ON THE FIRE THE HAZDING CONTROLLY TOOL TOWN THE SHAPE CONTROLLY CONTROLLY FOR THE SHAPE OF THE TOLE HIS DESCRIPTION OF THE PROPERTY AND COMPANY OF THE PROPERTY OF Assur NOT TO SCALE ASD IN THE COME OF THE CASH TO THE COME OF SURBINGERS HAS TASK! AN OF BOOK . THE GALLEST SHICKERS TO BE THE STORE OF WUDS COUNTY CRETOR OTO NO JOSS-41 EDEC OF MON-OF-HAP AXXXXXION! MARKE 200 ENEED NY LAKES BOUTH UR IN THE COLUTY OF FRESHO, STATE OF CALIFORNIA COMPLY Chair Cont Deput ANNEXATION NO. 2A CFD 2008-01 ANNEXATION NO. 94 CFD 2006-01 ANNEXATION NO. 10A TRACT 4968 **EXHIBIT A** TRACT 6226

EXHIBIT C

anning & Survent & Other end ones of street, freeno, calvoring the copage street the copage street the copage street the copage street SWEET HARDER: 8008-010 (635) DET STILLE NOORSH .W 86ET ANNEXATION MAP NO. 10A SITE 9 FRESHO, CA 99711 TAIL ENGINEERING, INC. WITTENLOW SPECIFIC PLAN THE DOBEST OF THE COURT OF THE DOCUMENT SINCE OF COURTS AND THE OFFICE OF THE COURTS OF COURTS COURTS COURTS OF THE OFFICE OF TH A COUNT COSTS HAT THE BONA HE SOURCE CREATERS OF MANCHON IS IN OR COMMANT FORMERS CORNEL OR 2004-01 POLICE POSTS COUNTY THE BONA HE SOURCES CORNEL OF RESPONSABLE CORNEL OF MANCHON IN SOURCE CONTINUES. ne os de do chacil an u ne coa a de l'Alenac Lu a as de des de l'Actual de de actor actor a reconstant de se de coard a social sui or coard an octor a coard a posse sui or coard an octor and actor actor and actor and actor actor and actor act (POLICE PROTECTION SERVICES), COUNTY OF FRESNO, STATE OF CALIFORNIA ANNEXATION MAP NO. 10A OF COMMUNITY FACILITIES DISTRICT NO. 2006-01 FRESNO COUNT VICINITY MAP NOT TO SOME THE UNIT HAS AND EAST OF A SAFELY SHOWN SHE SHOWN SHELL HE WASHE LINES AND SHOWN AS SAFELY HE SHELL SHE SAFELY HE HE TREND COUNTY ASSESSMENT MAY SHALL KNOWN TOWARD OF SELECTION THE CHAST HAS HAD AND MAKELS. ASSAT. WADDIN COUNTY THE R ME STEE OF HE LEW TO WE SAME TO SECONDED THE SAME OF OF BATCL. THE PROPERTY AND ADDRESS AND THE 2005-01 IN THE COUNTY OF FRESING, STATE OF CALIFORNIA enstage of the areason ACTUAL PROPERTY THE THE DESCRIPTION APIN LIMITS COT 1355 exempt from SAL FEES PER GC 27386.1 (2)(C) LEBENO. 7.00 O'Noi La Doute CASET 0 1/1-743, 000 TRACT 6226 TRACT 4934 ANNEXATION NO. 10A TRACT 6189 **EXHIBIT A**

Exhibit C

EXHIBIT A

(POLICE PROTECTION SERVICES), COUNTY OF FRESNO, STATE OF CALIFORNIA ANNEXATION MAP NO. 10A OF COMMUNITY FACILITIES DISTRICT NO. 2006-01

IN THE COUNTY OF FRESING, STATE OF CALIFORNIA

SITE #10

i endi conti da de min do popes dominis di accide di dicidenti incidis delle incide di pode median strassi, comit di misoli sue di cultore delle di dicide di accide di accide median mediano delle di si di si si si si si si si si di delle.

חום ... ארבים מי חב מחוד היה מסוים לה פוריות של מיום ביה מי במים אות היה מחוד

Came to the country surrander

IN THE LETTON OF AGOLD HIS AS HE WAS OF 3.47 OCCORD OF A HEAD OF ATTENDED OF A

THE DISTRICT OF THE SHOWING DAY SHALL OF BEING CONDICIONS OF THE SAME SPECIAL OF SHOWING OF SHALL DISTRICT OF THE SAME SHOWING OF SHALL DISTRICT OF THE SAME SHALL DISTRICT OF THE SAME

BOUGHESS OF COMMENT REPORTED FORMER OF JOSEPH OF STREET THE RELIEF OF THE CASH OF THE CONTROL OF THE STATE AND AND AND THE OFFICE OFFICE WE GENERAL STREET NO PREMIUM STATES. AND PREMIUM STATES AND PREMIUM STATES AND PREMIUM STATES AND PREMIUM STATES. AND PREMIUM CHAZ. AND PREMIUM CHAZ. AND PREMIUM CHAZ. STATE OF CHATTES AND PREMIUM FOR AND CHARACH AND PREMIUM FOR THE CORNEY OF THE COASH OF THE CO

S AND PART IN CIP NO. 2000-00 10-500 AN GO SECO HOST OF REDRICHMENT ESPARA LAST APPE SAMES SHIT MIT 10000 COMMECT 0

0

300-350-275



CFD 2008-01

NOT TO SCALE

SPEET WANDER

1-40- OF 145
JOB NAMED:
19-048

FRESNO COUNTY

VICINITY MAP

PHECISIAL IN

I IN THE COUNTY OF PRESIDE STATE OF COLFERNA

ON STIP ADI . ON PAN NOTTAX SHIFE 10

8068-014 (899) 1388 W. HERDON SUITE 119

FRESNO, CA 93711

ASSEMI GROUP

SITE NO

LEBEND

INNEXATION NO. 10A

MILLERTON ROAD

Exhibit C

CHESNO 0000-0vo (655) 1 44 OF 185 700 - 00V JOS ALMSETTE 19-648 1396 W. HERDON SUITE 110 CIVIL ENGINEERING INC FRESHO, CA 99711 PATENTON SPECIFIC PLAN MARINT INCLINIS EXEMPT HE ROSE-TH POLICE FRORESTING 2000, IN BOOK of, AT ROSES) ON INSI ST INVEST OF ASSE , наста стат вы те еты време въемеся в меском, ка на се совемет настел вомес на 2000 г. поста паста де си се си се си се и меском и песком те и си се си се на се си се на се и меском на 18,08... ne recelled on ARCH was in se son of 242, orace Bu a son 455, a was slid. Was o recessor so comment rates sonce so se someon sulfate ARMS To se orac or se cream econca a se coom or se o (POLICE PROTECTION SERVICES), COUNTY OF FRESNO, STATE OF CALIFORNIA ANNEXATION MAP NO. 104 OF COMMUNITY FACILITIES DISTRICT NO. 2006-01 VICINITY MAP SINCES, CONTO G TIERGE STORE OF OLITIMES, SHOW MESTIGE TO SCOON THE OF CAUTURE STORES AND CONTENS AS NOTURES AS NOTURES AS NOTURES, AS NOTICE, AS NOTURES, AS NOTICE, AS NOTURES, AS NOTUR BOATY RECOR NOTTOSCALE HE THESE COURT ASSESSMENT ARE SEALL CONTIN FOR ALL LITTLE OFFICE THE LAND AND DAILOSSING OF SACY LOTS AND A ON ALTHOUGH OF THE COUNTY BEACHER BEACHER OF ME LOSSES, COUNTY OF THE LOSSES COUNTY OF THE COUNTY OF MOERS COUNTY ALL WE THE OF THE DEST TO THE SERVER SERVED OF PROPERTY THE ID-DUTY AN OWN OF OW HO, JULY-B! IN THE COUNTY OF FRESHQ, STATE OF CALIFORNIA METTER OF 12 PERSON נוסק כי מסאי-טי-מה ASSESSORY NAMED LOF LINES CENTRA LINE STALL MAN THE LINES AND GREATSTAKE OF GAIN LUT OR PROPELL STREWS AT THIS EAGURA EXEMPT FROM SAL RESS TON GL 27988 (4Ke) CHEBEND ON CONTRACTOR CHARCE 0 THE GOARD OF SAFE ANNEXATION NO. 2A CFD 2006-01 ANNEXATION NO. 10A 0 **EXHIBIT A** TRACT 6226

EXhibitC

(POLICE PROTECTION SERVICES), COUNTY OF FRESNO, STATE OF CALIFORNIA ANNEXATION MAP NO. 104 OF COMMUNITY FACILITIES DISTRICT NO. 2006-01

IN THE COUNTY OF FRESNO, STATE OF CALIFORNIA

L anninc & Slimperinc & Civil Englikerin 1235 o Street, Fresno, Caltornine 93791 721: 929-045-0500 prat, 559-069-051

NO SHEELING INC.

SITE #12

а катар батат так та так из ровно преметел се межета во на ве помент педет ве как от педет се педет се педет с Внег се закрасть стану ву него и к педей метье педет него во ведет от се ведет, заго ег са везушен на 18-18%.

THE WING OF THE CORE TO THE MAND OF MATERIAS THE SALE OF THE SALE

SI STIS AUT. ON PARA WOTTAX SULLA

THE THE PROPERTY BEAUGUES OF COMMUNICATIONS GENERAL HE AND THE PROPERTY OF STREETS AND AND AN OF THE MUSTERN A PROPERTY AND AUTHORISE COLD, OF PRILL 1, ADM. IN ARTHUR STREET, SERVICES AND AND AN OF THE PROPERTY OF AUTHORISE. HE ENNO OF SUPPOSOS OF THE CONTIN OF TRESSE AMONGER HE CHECKING RANGHAM HAP OF THE CHOOTING SPIETS HAD HARMES COSE, ON SORVEST, CONTIN OF THE CHOOTING SPIETS HAD HARMES COSE, ON HARMES COSE, ON THE CHOOTING SPIETS HAD HARMES COSE, ON HARMES COSE, ON THE CHOOTING SPIETS HAD HARMES COSE, ON HARMES COSE, ON THE COSE OF ACTIONS OF THE ASSESSMENT WE BUT CANNOT BELLE CONCERNED THE MASS AND BARDANIC OF SICH LOTS AND PROPERTY PA RE LINES AND EMERGINS OF EACH LOT OR PARCEL SPORM IN THIS ENCORM SOURL BE THOSE CHES PAR



OU STILLS MOOREH .W 860

FRESNO, CA 83711





Servinger

NOT TO SCALE

10.16.26 0

EXHIBIT A

EXHIBIT C

SINGT NO WATER
LOS MANSONIN.
19-049 90EB-010 (655) 3729719 1389 W. HERDON SUITE 110 ET STIE AUT. ON TAM NOTTANBHINA WELCHELL BY: FRESNO, CA 93711 CINI ENCINEERING INC. THE REPORT OF THE COUNT OF THE COUNT OF THE PARTY INTERPRETAR OF THE COUNTY OF THE PARTY OF THE е «Селе селет не тем не запечаса се местем на га се семент преме запетата преме преме преме на селета дене не селета на селет AL PASSED OF A PASSED THE AT THE PASSED OF THE A PASSED OF THE OWN THE OWN OF THE OWN OF THE OWN OF THE OWN OWN THE OWN OF THE OWN OWN THE OWN OWN THE (POLICE PROTECTION SERVICES), COUNTY OF FRESNO, STATE OF CALIFORNIA ANNEXATION MAP NO. 10A OF COMMUNITY FACILITIES DISTRICT NO. 2006-01 SPTITE ALC. FRESHO COUNTY AMERICAN PRINCIS PER 1888 - 1889 - 1889 - 1889 - 1889 - 1889 - 1889 - 1889 - 1889 - 1889 - 1889 - 1889 - 1889 - 1889 - 1889 - 1889 - 1889 - 1889 - 1889 - 1889 - 1889 - 1889 - 1889 - 1889 - 1889 - 1889 - 1889 - 1889 - 1889 - 1889 - 1889 - 1889 - 1889 - 1889 - 1889 - 1889 - 1889 - 1889 - 1889 - 1889 - 1889 - 1889 - 1889 - 1889 - 1889 - 1889 - 1889 - 1889 - 1889 - 1889 - 1889 - 1889 - 1889 - 1889 - 1889 - 1889 - 1889 - 1889 - 1889 - 1889 - 1889 - 1889 - 1889 - 1889 - 1889 - 1889 - 1889 - 1889 - 1889 - 1889 - 1889 - 1889 - 1889 - 1889 - 1889 - 1889 - 1889 - 1889 - 1889 - 1889 - 1889 - 1889 - 1889 - 1889 - 1889 - 1889 - 1889 - 1889 - 1889 - 1889 - 1889 - 1889 - 1889 - 1889 - 1889 - 1889 - 1889 - 1889 - 1889 - 1889 - 1889 - 1889 - 1889 - 1889 - 1889 - 1889 - 1889 - 1889 - 1889 - 1889 - 1889 - 1889 - 1889 - 1889 - 1889 - 1889 - 1889 - 1889 - 1889 - 1889 - 1889 - 1889 - 1889 - 1889 - 1889 - 1889 - 1889 - 1889 - 1889 - 1889 - 1889 - 1889 - 1889 - 1889 - 1889 - 1889 - 1889 - 1889 - 1889 - 1889 - 1889 - 1889 - 1889 - 1889 - 1889 - 1889 - 1889 - 1889 - 1889 - 1889 - 1889 - 1889 - 1889 - 1889 - 1889 - 1889 - 1889 - 1889 - 1889 - 1889 - 1889 - 1889 - 1889 - 1889 - 1889 - 1889 - 1889 - 1889 - 1889 - 1889 - 1889 - 1889 - 1889 - 1889 - 1889 - 1889 - 1889 - 1889 - 1889 - 1889 - 1889 - 1889 - 1889 - 1889 - 1889 - 1889 - 1889 - 1889 - 1889 - 1889 - 1889 - 1889 - 1889 - 1889 - 1889 - 1889 - 1889 - 1889 - 1889 - 1889 - 1889 - 1889 - 1889 - 1889 - 1889 - 1889 - 1889 - 1889 - 1889 - 1889 - 1889 - 1889 - 1889 - 1889 - 1889 - 1889 - 1889 - 1889 - 1889 - 1889 - 1889 - 1889 - 1889 - 1889 - 1889 - 1889 - 1889 - 1889 - 1889 - 1889 - 1889 - 1889 - 1889 - 1889 - 1889 - 1889 - 1889 - 1889 - 1889 - 1889 - 1889 - 1889 - 1889 - 1889 - 1889 - 1889 - 1889 - 1889 - 1889 - 1889 - 1889 - 1889 - 1889 - 1889 - 1889 - 1889 - 1889 - 1889 - 1889 - 1889 - 1889 - 1889 - 1889 - 1889 - 1889 - 1889 - 1889 - 1889 - 1889 - 1889 - 1889 - 1889 - 1889 - 1889 - 1889 - 1889 - 1889 - 1889 - 1889 - 1889 - 1889 - 1889 - 1889 - 1889 - 1889 - 1889 - 1889 - 1889 - 1889 - 18 VICINITY MAP NOT TO SCALE HE UNES AND ENGINEERS OF CHOS LOS LOS TOTAL SHOWN HE REVIEW SHOUL RE RICK LUSTS AND REFERENCE AS SHOWN ON THE FIYEM THE FREEDS COUNTY ASSESSED SAME CONTROL FOR ALL ORDAN CONTRACTOR OF LINES AND DEPOSITIONS OF SUMM LUIS AND APPROXIMATE MUDITA COUNTY ALTS IN THE OFTIES OF INC CLOTH IN THE BAND OF SOPRINGED INC. 2019 OF OFTIES OF OF PERSON. JOIN 10-2002 ON OTO OT WASHINGTON STOCKED EXECUTES AMADIMINON CYB. NO. 2008-01 IN THE COUNTY OF FRESNO, STATE OF CALIFORNIA ACRESADIT MARKET DESCRETTON CONTEN UNE ADT UNES APIN LIBBRE LEBEND STIE WIS 04,657 0 ANNEXATION NO. 10A 0 ANNEXATION NO. 24 0 EXHIBIT A

Exhibit C

Planning & Surveying & Cupl. Euclineithig 12) a Ostaeet, Fresho, California 93781 Tel: 552449-4500 Fall Stage Astu WWW.Pricking Cupl. 1887 FRESHO Lad Or | 46. Jan Harber. Jan Harber. 90E9-000 (859) AN DE 1398 W. HERDON SUITE 110 ANNEXATION MAP NO. 10A SITE 14 EIVIL ENGINEERING, INC. FRESNO, CA 99711 DITS WHO FORE PACES PARTIES LISTE COLANT OF FRESIGN, STATE OF CULTURAL (POLICE PROTECTION SERVICES), COUNTY OF FRESNO, STATE OF CALIFORNIA ANNEXATION MAP NO. 104 OF COMMUNITY FACILITIES DISTRICT NO. 2006-01 A KATHY CHRIF THE THE THE WE STARK ELEMENT OF MEDIUS IN THE COMMENT REALIST SCHOOL IN SOLIS FOLLOWING STATIST, THEN BY SERVICIES OF THE CORMY OF INDIA A ROLLIN RETING RECORD WITH THE CALLE." HEN'D BY BY BY IN THE STALLING HEN BY BARBA VICINITY MAP NOT TO SCALE I HAVE HE HAVE OF JUST LIS BRINGS, BADES IN THE BUSINES OF THE THEY HAVE LIBERT OF SOOM OF THE THEFTO THE MESOD COLUMN ASSESSORS WAY SHALL COMINY THE ALL GITTE CONCITUTE THE LARS AND GROWNINGS OF SUCH LISTS AND PARTIES ng ne23f has a fighes L, with us we have or 3:14 L occurs C us us near 155_1 is many , 7L... users or execution records toward was a recursor in 1921, 49242421 in me onto or me. TO M ME ONCE OF ME OUTH TO THE MADE OF SPECIMENT INSTALL OF OF MACHINE AND D. COLOR DATE OF THE STATE OF IN THE COUNTY OF FRESHO, STATE OF CALIFIATION STATE WAS CONTRA LIME Sweet note eventy from 581 fees 18K GC 27506.1(2)(C) STOR FORDS STIE 4018 OBJECT 0 **EXHIBIT A**

EXMIDIT

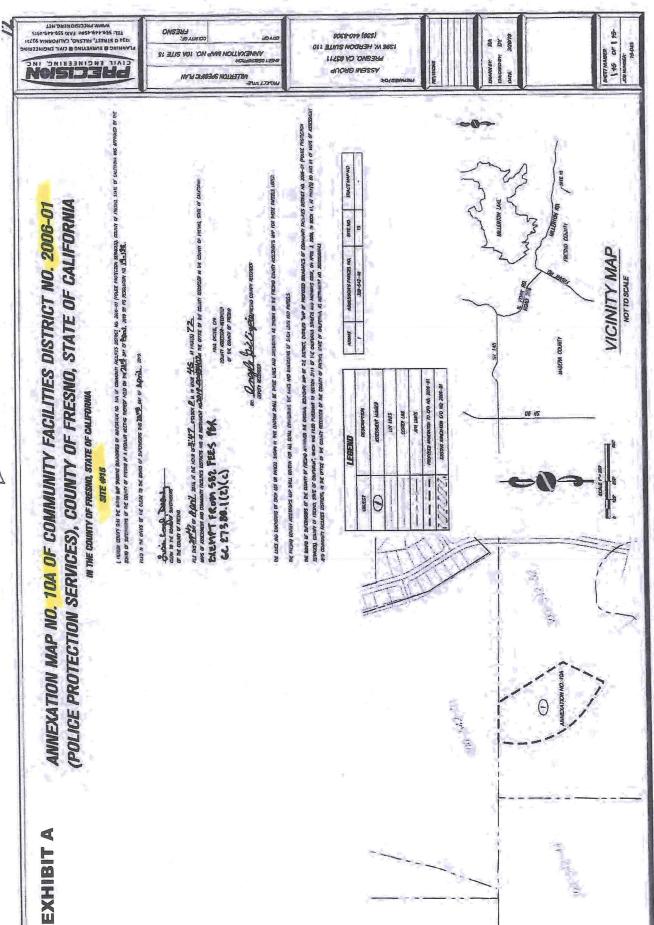


EXHIBIT D

Mello-Roos Escalation Factor Tax Calculation For Fiscal Year 2020-21 Countywide CFD No. 2006-01

Single Family

CPI for Current Period April 2020	290.304
less: CPI for Previous Period -April 2019	288.266
Index Point Change	2.038
Divide by Previous Period CPI (April 2019)	288.266
Equals Annual Escalation Factor	0.707%
Plus 3%	3.000%
	3.707%
Less: Escalation Adjustment	0.000%
	3.707%
Base FY 2020-21 (BAI#34, 07/9/19)	\$ 741.06
Escalation (Base X Escalation factor of 3.707%)	\$ 27.47
Base plus Escalation	\$ 768.53

Single Family dwelling Tax

Sources: CPI calculated using data from:

www.bls.gov/CPI

CPI-Urban Wage Earners and Clerical Workers for San Francisco/Oakland/San Jose, CA - 06/02/20 Base FY 2019-20 obtained from BAI #34, 07/9/19

EXHIBIT D

Mello-Roos Escalation Factor Tax Calculation For Fiscal Year 2020-21 Countywide CFD No. 2006-01

Multi Family

CPI for Current Period April 2020	290.304
less: CPI for Previous Period -April 2019	288.266
Index Point Change	2.038
Divide by Previous Period CPI (April 2019)	288.266
Equals Annual Escalation Factor	0.707%
Plus 3%	3.000%
	3.707%
Less: Escalation Adjustment	0.000%
	3.707%
Base FY 2020-21 (BAI#34, 07/9/19)	\$ 557.45
Escalation (Base X Escalation factor of 3.707%)	\$ 20.66
Base plus Escalation	\$ 578.11

Multi family dwelling tax

Sources: CPI calculated using data from: <u>www.bls.gov/CPI</u>

CPI-Urban Wage Earners and Clerical Workers for San Francisco/Oakland/San Jose, CA - 06/02/20 Base FY 2019-20 obtained from BAI #34, 07/9/19

EXHIBIT E

COUNTYWIDE CFD NO. 2006-01

FY 2020-21

Escalation Factor Adjustment Calculation

Multi Family dwelling

	268.896	278.039	9.143 (Apr - Apr)	3.400% CPI %	3.000% +	2000 P 1000 P 10	6.400% Annual Escalation ractor
	Apr 2017	Apr 2018					alation Factor
on Factor	278.039	288.266	10.227 (Apr - Apr)	3.678% CPI %	3.000%		6.678% Annual Escalation Factor
Annual Escalation Factor	Apr 2018	Apr 2019					tion Factor
	288.266	290.304	2.038 (Apr - Apr)	0.707% CPI %	3.000%		3.707% Annual Escalat
	April 2019	April 2020					16.785%
	īdo	- GO	Index Point Change from Prior Year			Cumulative Annual	Escalation Factor 16.7

	\$ 143,615.69 \$ 153,688.41 \$ 10,072.72 7.014%	7.014% Increase
	2016-17	
Actual Costs (Sal & Benefits)	2017-18 \$ 153,688.41 2018-19 \$ 159,766.47 \$ 6,078.06 3.955%	3.955% Increase
Actual Costs (\$	2017-18	
	ESTIMATE 2018-19 \$ 159,766.47 2019-20 \$ 172,097.51 \$ 12,331.04 7.718%	7.718% Increase
		18.687%
	Estimate	Cumulative Increase

If the Cumulative Increase is equal to or greater than the Cumulative Annual Escalation Factor, then the amount of the Escalation Factor Adjustment shall be zero. If the Cumulative Increase is less than Cumulative Annual Escalation Factor, then the difference thereof shall be the amount of the Escalation Factor Adjustment

					578.11 FY 2020-21 Special Tax Rate-Multiple Family Dwelling
557.45	3.707%	0.000%	3.707%	20.66	578.11
€9				₩.	₩
Base FY 2019-20 (BAI#34, 07/09/19) \$	Annual Escalation Factor %	Annual Escalation Factor Adjustment %	•	Annual Escalation \$	Base + Escalation \$

Sources: CPI calculated using data from:

CPI-Urban Wage Earners and Clerical Workers for San Francisco/Oakland/San Jose, CA - 06/02/20 Base FY 2019-20 obtained from BAI #34, 07/09/20

www.bls.gov/CPI

EXHIBIT E

COUNTYWIDE CFD NO. 2006-01

FY 2020-21

Escalation Factor Adjustment Calculation

Single Family Dwelling

			Annual Escalation Factor	Factor		
ā	April 2019	288.266	Apr 2018	278.039	Apr 2017	268.896
	April 2020	290.304	Apr 2019	288.266	Apr 2018	278.039
Index Point Change from Prior Year		2.038 (Apr - Apr)		10.227 (Apr - Apr)		9.143 (Apr - Apr)
		0.707% CPI %		3.678% CPI %		3.400% CPI %
		3.000%		3.000%		3.000% +
Cumulative Annual		1		Actor acitology losses A 700E0 0	Š	6 400% Annual Escalation Factor
Escalation Factor 16.785%	%5	3.707% Annual Escalation Fa	on Factor	6.678% Annual Escalation Fac		

			se
	\$ 143,615.69 \$ 153,688.41 \$ 10,072.72	7.014%	7.014% Increase
	2016-17		
ıl & Benefits)	2017-18 \$ 153,688.41 2018-19 \$ 159,766.47 \$ 6,078.06	3.955%	3.955% Increase
Actual Costs (Sal & Benefits)	2017-18		5
	2018-19 \$ 159,766.47 2019-20 \$ 172,097.51 \$ 12,331.04	7.718%	7.718% Increase
	2018-19		18.687%
	Estimate		Cumulative Increase

If the Cumulative Increase is equal to or greater than the Cumulative Annual Escalation Factor, then the amount of the Escalation Factor Adjustment shall be zero. If the Cumulative Increase is less than Cumulative Annual Escalation Factor, then the difference thereof shall be the amount of the Escalation Factor Adjustment

					768.53 FY 2020-21 Special Tax Rate-Single Family Dwelling
741.06	3.707%	0.000%	3.707%		
₩				₩	ss
Base FY 2019-20 (BAI#34, 07/09/19) \$	Annual Escalation Factor %	Annual Escalation Factor Adjustment %	• ,	Annual Escalation \$	Base + Escalation \$

Sources: CPI calculated using data from:

www.bls.gov/CPI

CPI-Urban Wage Earners and Clerical Workers for San Francisco/Oakland/San Jose, CA - 06/02/20

Base FY 2019-20 obtained from BAI #34, 07/09/19